





WELL COMPLETION REPORT SAWBELLY-1 VOLUME 1 BASIC DATA

- . m.

GIPPSLAND BASIN VICTORIA

ESSO AUSTRALIA LIMITED

COMPILED BY: A.P. CLARE:

APRIL 1990

1 provide and the

WELL COMPLETION REPORT

VOLUME 1: BASIC DATA

<u>CONTENTS</u>

- 1. WELL DATA RECORD
- 2. OPERATIONS SUMMARY
- 3. CASING DATA
- 4. CEMENTING DATA
- 5. SAMPLES, SIDEWALL CORES
- 6. WIRELINE LOGS AND SURVEYS
- 7. TEMPERATURE RECORD

<u>FIGURES</u>

- 1. LOCALITY MAP
- 2. WELL PROGRESS CURVE
- 3. WELL BORE SCHEMATIC
- 4. ABANDONMENT SCHEMATIC
- 5. HORNER TEMPERATURE PLOT SUITE 2

APPENDICES

- 1. LITHOLOGICAL DESCRIPTIONS
- 2. SIDEWALL CORE DESCRIPTIONS

ESSO AUSTRALIA LTD

1. WELL DATA RECORD

SAWBELLY-1

LOCATION	:	Latitude : 38 ⁰ 22' 31.0" South Longitude : 148 ⁰ 02' 05.9" East X = 590404.27 mE Y = 5752024.17 mN Map Projection: UTM Zone 55 Geographical Location: Bass Strait, Victoria Field: Sawbelly-1
PERMIT	:	Vic/P26
ELEVATION	:	21m
<u>WATER_DEPTH</u>	:	63m
TOTAL DEPTH	:	3068m
PLUG BACK TYPE	:	Cement Plug
<u>REASONS FOR</u> PLUGGING BACK	:	Plugged and abandoned
MOVE IN	:	03/03/90 0400 hours
SPUDDED	:	04/03/90 0815 hours
REACHED T.D.	:	1 21/03/89 1630 hours
<u>RIG_RELEASED</u>	:	1 26/03/89 2000 hours •
<u>OPERATOR</u>	:	Esso Australia Resources Limited
PERMITTEE OR LICENCEE	:	Esso/BHP Petroleum (Victoria) Pty. Ltd.
ESSO INTEREST	:	50%
OTHER INTEREST	:	50%
CONTRACTOR	:	South Seas Drilling Company
RIG NAME	:	Southern Cross
EQUIPMENT TYPE	:	Semi-submersible
TOTAL RIG DAYS	:	24.0
DRILLING AFE NO.	:	230002 (Segment 34)
TYPE COMPLETION	:	Plugged and abandoned
WELL CLASSIFICATION	:	Before Drilling: Wildcat After Drilling: Plugged and abandoned

.

ESSO AUSTRALIA LTD. SAWBELLY-1 FINAL WELL REPORT Operations Summary

1. MOVING/MOORING

After completing the Nerdlihc Company farm-out, the Southern Cross was in west by the MV Torungen Supplier to the Sawbelly-1 location. The rig passed the line of longitude that it had originally departed from to begin the farme at 1900 hours March 2, 1990. At this time, the rig and associated that party charges went back under contract to Esso. The rig arrived in the proximity of the location at 0400 hours March 3, 1990. However, because the rig was approaching location on an unsuitable heading, it was necessary to make a second approach and the No. 1 anchor was not dropped until 0520 hours

MV's Torungen Supplier and Lady Penelope ran and set the eight anchors in 11.25 hours. While the Torungen Supplier was running anchor No. 7. the vessel had a power control failure causing engine power to briefly go to 100% before all power was lost. The vessel drifted over the No. 6 mooring wire before power was restored. No damage to the wire was observed and the anchor was set without further incident. As part of SSDC's mooring equipment maintenance plan, new forged swivels and pear links were installed on mooring lines Nos. 2 and 7. The anchors were load tested to 250 kips and slacked off to an operating pretension of 80-100 kips. After ballasting down, the TOP was run and landed at a seafloor depth of 84m RKB. The rig position was subm on a bearing of 300° from the called location.

2. DRILLING OPERATIONS

a) <u>26" Hole/20" Casing</u>

After setting the TGB the 26" bit/26" hole opener BHA was made up and stabbed into the TGB and the well was spudded at 0815 hours March 4. 1990. The 26" hole was drilled from 84m to 205m, at an average RCP of 13.1 mph, using seawater and high viscosity gel slugs to clean the hole. After pumping a high viscosity sweep, 275 bbls of high viscosity mud was spotted, a Totco was dropped and the bit was pulled to the seafloor. The Totco was recovered $(1/4^{\circ})$ and the bit was RIH. No drag or fill was encountered, 350 bbls of high viscosity mud was spotted in the hole at TD and the drillstring was POOH to just below the seafloor and an additional 100 bbls of high viscosity mud was spotted. The drillstring was then POOH to run casing.

Eight joints of 20", 94 ppf, X-56, RL-4S casing, plus a crossover jont (129 ppf, RL-4S x ALT-2) and the 24" pile joint/18^{3/4}" Vetco SG-5 wellhead assembly were run with the 20" shoe at 198m. The casing was cemented to the seafloor, using a drillpipe stinger, with a lead slurry of 750 sx of Class "G" cement plus 2.2% prehydrated gel and a tail slurry of 600 sx of Class "G" cement plus 1.5% CaCl₂.

The BOP stack was run and landed and the shear rams, wellhead connector and casing were tested to 500 psi.

b) <u>171/2" Hole/133/8</u>" Casing

A 171/2" center jet bit and pendulum BHA were picked up and RIH to the TOC at 192m. The cement and 20" casing shoe were drilled and the 17-1.2" hole was drilled from 205m to 815m at an average ROP of 20.9 mph using a seawater/gel mud. After reaching TD, a Totco was dropped and a wiper trip was made to the 20" casing shoe. The Totco was recovered $(1/2^9)$ and the bit was RIH and three meters of fill was washed. The hole was then circulated clean, the drillstring was POOH and the BHC/GR/CAL log was run.

The wearbushing was pulled and 61 joints of $13^{3/8"}$, 54.5 ppf, K-55. BTC casing, plus the casing hanger pup joint (68 ppf, N-80) were run and landed with the shoe at 800m. The casing was cemented in place with 1000 sx of Class "G" neat cement. The estimated TOC was calculated to be at 300m based on an 18" average hole diameter as per the caliper log. The plug was bumped and the pressure was increased to 1500 psi to test the casing. After circulating the riser, closing the annular and flushing the wellhead sealing area with 10 bbls of high viscosity mud, the packoff was successfully energized, using a cementing kelly, and tested to 200/2000 psi along with the BOP stack. A Phase I PIT was run against the shear rams to 1500 psi and the choke manifold was tested to 200/1500 psi.

c) <u>12¹/4" Hole</u>

An ATJ-1 bit and pendulum BHA, with a $12^{3/16}$ " stabilizer, were RIH to the TOC at 772m. The cement plugs and float collar/float shoe were drilled out and 3m of new hole was drilled to 818m, where a Phase II PIT was conducted to leakoff at 540 psi (13.3 ppg EMW).

The $12^{1/4}$ " hole was drilled from 818m to 1915m in one bit run, at an average ROP of 23.4 mph. This bit run set the record for the most footage drilled by one rock bit (1100m) for all wells drilled (47) in the Bass Strait by the Southern Cross. This surpassed the record of 1007m set on the Conger-1, the nearest offset well. Lithology in this section graded from the Gippsland Limestone to the Lakes Entrance formation. which was picked at \pm 1720m. While drilling this section at about 1683m, the mud in the hole was displaced with a 9.0 ppg, 6% KCl mud system. While POOH from 1915m, up to 100 kips of overpull was encountered. Therefore, the bit was run back to bottom and the hole was then POOH with 40 kips maximum overpull and graded T2 B4 I after running 49 hours.

An S84F bit was then RIH to 1824m, where a bridge was tagged. Tight hole was reamed to bottom and drilling in the 12-1/4" hole continued from 1915m to 1974m, until both mud pumps quit working. Thirty minutes of NPT were incurred before coming back on-line. The Top of the Latrobe Group was encountered at 1984m. The S84F bit drilled from 1915m to 2320m at an average ROP of 9.5 mph. When POOH to change the bit, 70 kips of overpull were encountered over the interval 2234-2034m. A survey showed that the hole deviation was 3.5° at 2320m. The bit was 5/8" out of gauge. Because of this, the ATJ-22 which was run back reamed for 2 hours from 2269m to TD at 2320m before drilling ahead to 2373m at an average ROP of 3.6 mph. A bit change was made due to low rate of penetration, probably due to broken teeth from the previous bit run. This bit came out of the hole 1/8" undergauge. An HP53A was RIH and spent 5 hours reaming from 2201m to TD at 2373m before drilling ahead to 2646m at 7 mph. Again, the bit was 1/8" undergauge. A Smith F27D was used to drill from 2646 to 2925m at an average ROP of 4.8 mph. The drillstring was POOH without incident. This bit was in gauge after 57-3/4 hours of drilling. Because TD was near, a HTC ATJ33 bit was used to TD the well at a depth of 3068m. A survey at TD showed a deviation of 1.9°.

After rigging up Schlumberger, electric logs were run as follows

Run No. 1 = DLL/MSFL/LDL/CNL/GR/BHC/AMS
Run No. 2 = WST (11 levels)
Run No. 3 = SWC (60 cores shot, 45 recovered)

3. <u>PLUG & ABANDONMENT</u>

- After completing final logs, open-ended drillpipe was RIH to 2070m and a 100m balanced cement plug (P & A Plug No. 1) was set across the Top of Latrobe using 240sx of Class "G" neat cement mixed in freshwater. After tagging the plug with 15 kips at 1990m, the pipe was pulled up to 850m and a 100m balanced cement plug (P & A Plug No.2) was set across the 13³/8" casing shoe using 285sx of Class "G" neat cement mixed in seawater. The plug was later pressure tested to 1500 psi and tagged at 752m with 15 kips.

After POOH and retrieving the wearbushing, Schlumberger was rigged up and the $13^{3/8}$ " casing was cut at 168m using a Pengo explosive cutter. A spear was run to retrieve the 13-3/8" casing.

Open-ended drillpipe was RIH and a 198m balanced cement plug (P & A Plug No. 3) was set across the $13^{3/8}$ " casing stub, from 198m to 118m, using 360sx of Class "G" cement mixed in seawater. While laying down drillpipe, Plug No. 3 was pressure tested 500 psi.

The inner barrel of the slip joint was then pinned closed and the BOP stack and riser were pulled. A mechanical cutter was RIH and the 20" casing was cut at 93.6m (\pm 1m below the pile joint assembly ALT-2 connector). An 183/4" wellhead running tool and bumper sub were then run and the wellhead. PGB and TGB were retrieved and laid down.

4. PULLING ANCHORS

After the rig was deballasted from drilling draft to transit draft (21.7ft), the MV Torungen Supplier recovered anchors No. 7,3,6 and 2. The MV Lady Caroline recovered anchors 4,5,8 and 1. The anchors were recovered in 33 hours. Included in this time was 8.75 hours of NPT standing by for fog to lift to bring required personnel on board for the rig move. Also included are 8.25 hours required to recover the No. 4 pendant line. The line had been dropped as it was being transferred from the workboat to the rig. The rig departed location enroute to Terakihi-1 at 2000 hours March 26, 1990.

While deballasting/pulling anchors, a seabed survey of the location was conducted using the RCV 225 vehicle.

-CSG HANGER: SG-5, TYPE I, S/N 336470-3 (LOCK RING REMOVED) CASING HANGER PUP JOINT 58 INTERMEDIATE JOINTS 7 INTERMEDIATE JOINTS WELLHEAD: VETCO SG-5 S/N 854220-1 -PACKOFF ASSY: SG-5, FLOAT COLLAR JOINT FLOAT SHOE JOINT FLOAT SHOE JOINT REMARKS CROSSOVER JOINT FLOAT JOINT S/N 34092 1 ACROSS COLLAR 1 ACROSS FIRST FIVE COLLARS **CENTRALIZER** POSITION NONE NONE NONE NONE NONE NONE NONE SAWBELLY-1 FINAL WELL REPORT (mRKB) ESSO AUSTRALIA LTD. DEPTH SHOE 198 800 CASING DATA 11 11 11 11 11 11 11 11 11 11 9.83 12.43 82.95 11.70 116.91 11.58 11.59 2.56 11.56 716.10 678.81 LENGTH (m RL-4S x ALT-2 CONNECTION RL-4S ALT-2 RL-4S BTC BTC BTC BTC BTC GRADE X-56 X-56 X-56 K-55 K-55 K-55 K-55 N-80 WEIGHT (LB/FT) 54.5 54.5 54.5 54.5 94 94 129 670 68 13-3/8 (In.) 9 20 24 20 20

800m. TESTED TO 1500 PSI, TAGGED WITH 15 KIPS. SET ACROSS 13-3/8" CASING STUB @ SET ACROSS 13-3/8" CASING SHOE @ SET TO COVER THE TOP OF LATROBE PICKED @ 2020m. TAGGED WITH 15 PROVIDE 200% EXCESS ABOVE GAUGE CMT VOLUME BASED ON 18" AVERAGE HOLE DIAMETER. BUMPED PLUG WITH HOLE VOLUME W/ TOC @ SEAFLOOR. CMT VOLUME AS PER PROGRAM TO CEMENT THROUGH DP STINGER. 168m. TESTED TO 500 PSI. REMARKS 1500 PSI. KIPS. WATER MIX FW MS MS MS FW MS 1.5% CaCl2 (BY WT CMT) SAWBELLY-1 FINAL WELL REPORT (BY WT CMT) (MM % NM) ADDITIVES 2.2% PHG 0.5%HR6L ESSO AUSTRALIA LTD. CEMENT DATA (PPG) 13.2 15.8 15.8 15.8 15.8 15.8 SLURRY WEIGHT VOLUME (SX) 750 600 240 285 1000 360 CLASS "G" CLASS "G" CLASS "G" CLASS "G" CLASS "G" CLASS "G" CEMENT ТүрЕ INTERVAL (M-RKB) 2070-1970 800-300 850-750 198-118 198-84 20" PRIMARY 20" PRIMARY P&A PLUG NO.1 P & A PLUG NO.2 P & A PLUG NO.3 13-3/8" PRIMARY TYPE JOB LEAD TAIL (1990) DATE 05-Mar 05-Mar 23-Mar 08-Mar 22-Mar 23-Mar

5. <u>SAMPLES, SIDEWALL CORES</u>

SAWBELLY-1

<u>INTERVAL</u> (m)	TYPE
815 - 3068	Cutting samples - 3 sets of washed and oven dried and 1 set of bagged air dried cuttings.
	Samples from 815 - 1920m at 10m intervals. Samples from 1920 - 3068m at 5m intervals.
815 - 3068	Unwashed composite tinned samples for geochemistry
	Samples from 815 - 1920m at 30m intervals. Samples from 1920 - 3068m at 15m intervals.
1976 - 3022	CST, 60 Shot, Recovered and Brought 43.

6. <u>WIRELINE LOGS AND SURVEYS</u> <u>SAWBELLY-1</u>

TYPE AND SCALE		FROM	TO
	<u>SUITE 1</u>		
BHC-CAL-GR	1:200 1:500	815.0 -	63.0
	<u>SUITE 2</u>		
DLL-MSFL-SP-GR	1:200 1:500	3065.0 -	798.0
LDL-CNL-GR	1:500 1:200	3059.5 -	1925.0
BHC - GR	1:500 1:200	3042.0 -	798.0
WSS	14 Levels	3069.5 -	798.5
CST-GR	(60 Shots)	3022.5 -	1976.0

04890123

Î

Ì

Î

7. TEMPERATURE RECORD - SAUBELLY-1

I

LOGGING RUN	THERMOMETER DEPTH (m)	MAX. RECORDED TEMPERATURE (C ^O)	CIRCULATION TIME (t _k) (hours)	TIME AFTER CIRCULATION STOPPED (t)	HORNER TEMPERATURE (C ^O)	GEOTHERMAL GRADIENT (C ^O /km)
Suite 1						
BHC-CAL-GR	815	44	1H 30M (1.5)	4H 26M(4.3)		
Suite 2						
DLL-MSFL-LDL-CNL-BHC-GR-SP WSS CST's	3065.0 3069.5 No Thermometers Run	82.2) 94.0)	1H 30M (1.5)	8H 18M(8.3) } 13H 40M(13.66) }	96	28.82

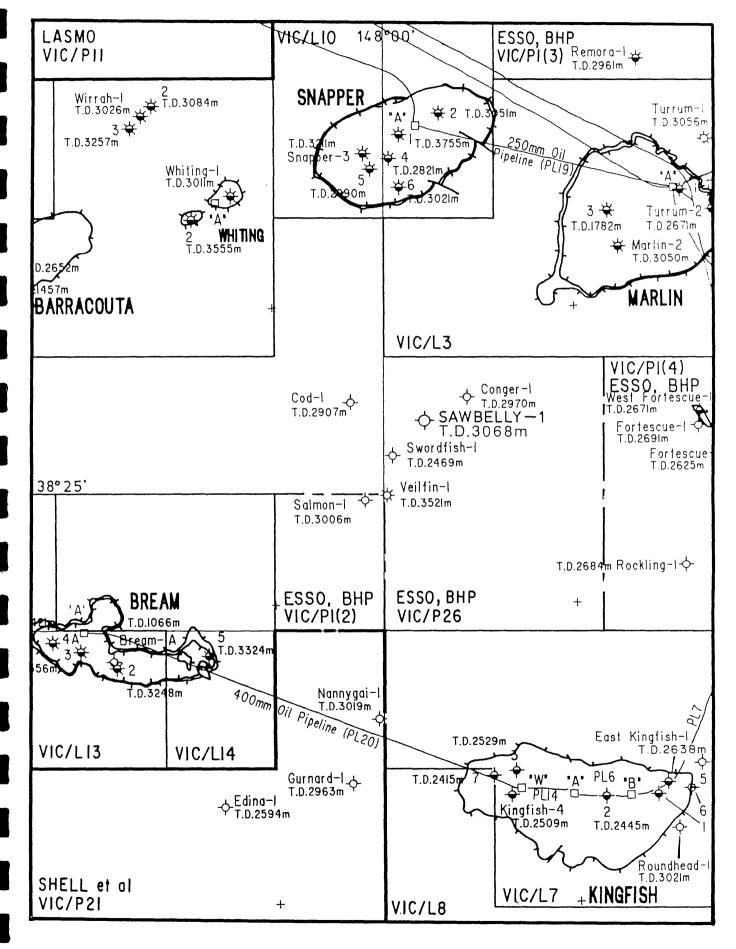
FIGURES

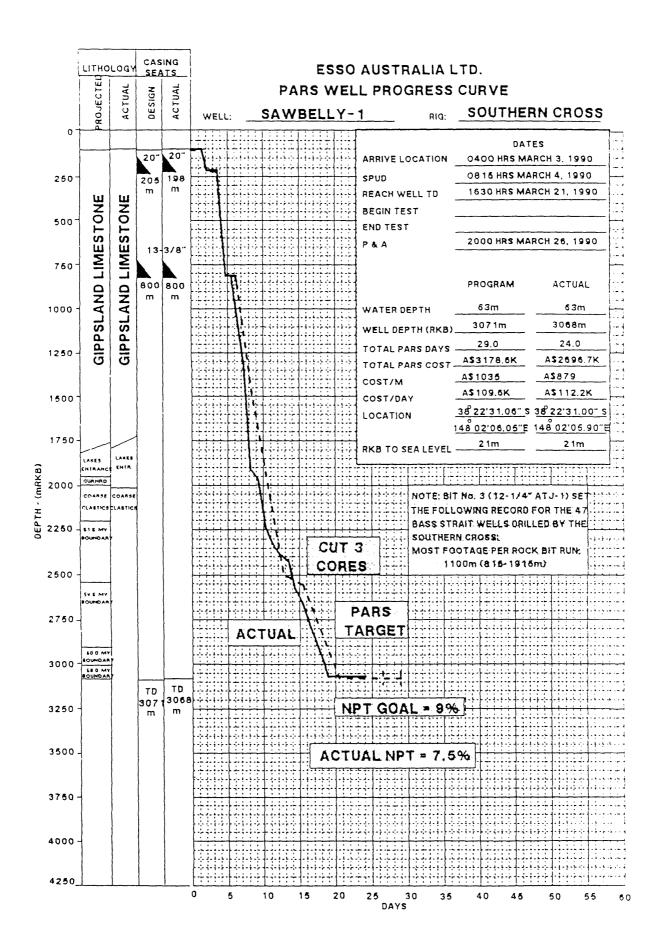
| |}

SAWBELLY-1 Location Map

Looution mup

Scale 1: 250 000

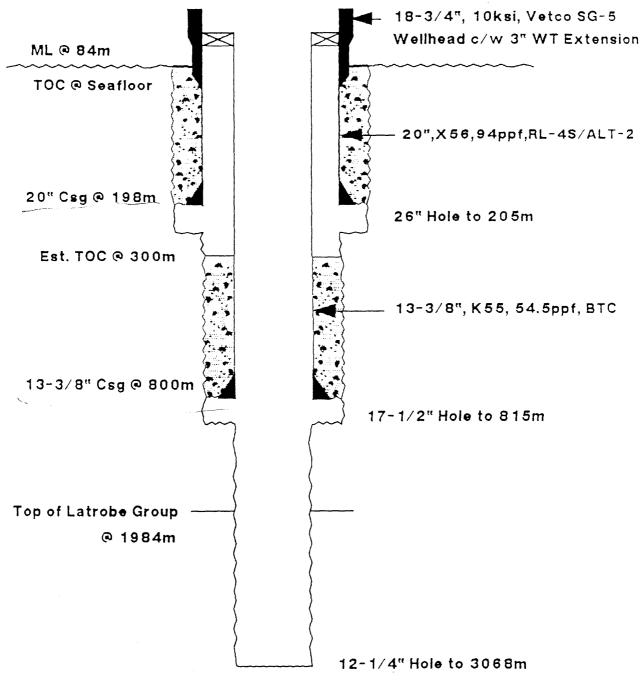




ESSO AUSTRALIA LTD. SAWBELLY-1 FINAL WELL REPORT WELLFORE SCHEMATIC

MSL @ 21m

RKB

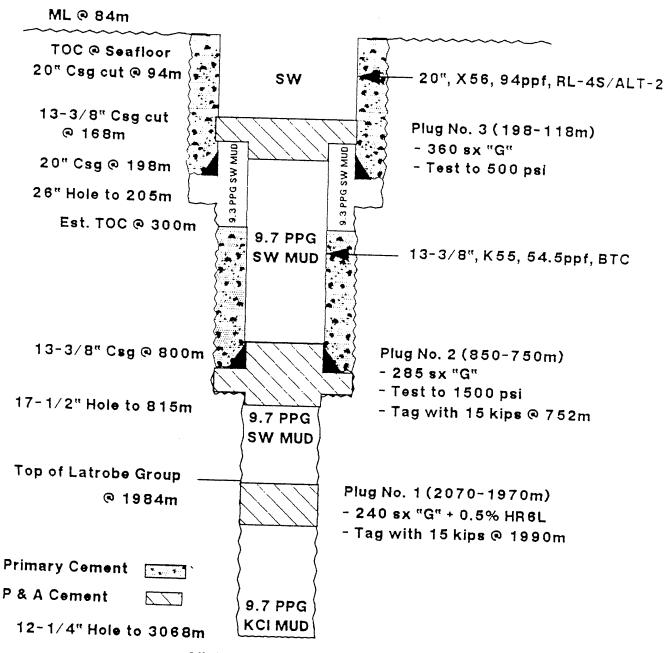


All depths are meters RKB

ESSO AUSTRALIA LTD. SAWBELLY-1 P & A FINAL WELLBORE ABANDONMENT SCHEMATIC

MSL @ 21m

RKB



All depths are meters RKB

00 0 8 06 01 01.1 0°96 11 HORNER TEMPERATURE = WSS -12 SAWBELLY-1 4. 1.15 DLL-MSRL-LDL-CNL-BHC-GR KB height = 2IM SEA BOTTOM TEMPERATURE = 10°C Geothermal Gradient = 0.0288°C/M = 28.82°C/KM HORNER TEMPERATURE PLOT WIRELINE LOGGING SUITE 2 $\Delta t = time since circulation$ WATER DEPTH = 63M tk = circulation time 1.17 6[.]

J° JAUTARJAMAT

 $\frac{\dagger k + \Delta \dagger}{\Delta \dagger}$

APPENDIX 1

Ľ

Ľ

Lithology Descriptions

Depth	<u>%</u>	Description
1920	100	CALCAREOUS CLAYSTONE: Medium grey,
		homogeneous, grades to calcsiltite in part.
		abundant micropyrite, common forams, trace
		shell fragments, trace echinoid spines,
		blocky, soft to firm.
1925	100	CALCAREOUS CLAYSTONE: As above, rare pyrite.
		trace micromica, trace forams.
1930	100	CALCAREOUS CLAYSTONE: As above, common
		forams, rare loose iron stained quartz
		grains.
1935	100	CALCAREOUS CLAYSTONE: As above, common
		forams, no pyrite, no glauconite.
1940	100	<u>CALCAREOUS CLAYSTONE</u> : As above.
10/5	100	
1945	100	<u>CALCAREOUS CLAYSTONE</u> : As above.
1950	100	CALCAREOUS CLAYSTONE: As above.
1750	100	<u>ombindious omnisione</u> . As above.
	100	<u>CALCAREOUS CLAYSTONE</u> : As above.
1960	100	CALCAREOUS CLAYSTONE: As above, rare very
		fine glauconite nodules, rare nodular pyrite,
		becoming slightly silty.
1965	100	<u>CALCAREOUS CLAYSTONE</u> : As above, rare very
		fine glauconite nodules.

<u>Depth</u>	<u>%</u>	Description
1970	100	CALCAREOUS CLAYSTONE: As above becoming
		medium grey, trace loose silt sized quartz
		grains, common forams.
1975	100	CALCAREOUS CLAYSTONE: As above.
1980	100	CALCAREOUS CLAYSTONE: As above.
1985	100	CALCAREOUS CLAYSTONE: As above.
1990	100	<u>CALCAREOUS CLAYSTONE</u> : Olive green to buff,
		common to abundant very fine to fine
		glauconite nodules, blocky, firm to soft.
1995	100	<u>CALCAREOUS_CLAYSTONE</u> : Olive green to medium
		brown, common fine to medium dark green
		glauconite nodules, trace to minor pyrite,
		common to abundant very fine to silty loose
		quartz grains, blocky soft to firm.
2000	100	CALCAREOUS CLAYSTONE: As above, trace black
		calcareous forams, common loose silt as
		above.
2005	100	<u>CALCAREOUS_CLAYSTONE</u> : As above, rare
		crystalline gypsum (?cavings).

Lithology Descriptions

<u>Depth</u>	<u>%</u>	Description
2010	100	CALCAREOUS CLAYSTONE: As above.
	Trace	SANDSTONE: Light grey, translucent (waxy
		lustre), medium grained, angular
		(crystalline) to well rounded, frosted
		surface texture, loose, good inferred
		porosity, no fluorescence.
2015	90	CALCAREOUS CLAYSTONE: As above, common
		forams, fish tooth.
	10	<u>SANDSTONE</u> : As above, predominantly very well
		rounded, polished medium quartz grains, trace
		glauconite staining, no inferred porosity, no
		fluorescence.
2020	85	<u>CALCAREOUS CLAYSTONE</u> : Becoming silty,
		sideritic and micromicaceous.
	15	SANDSTONE: As above, medium to coarse, loose
		polished quartz grains, well rounded, common
		brown residual oil staining, fair inferred
		porosity, no fluorescence, no cut.
2025	90	SANDSTONE: Light brown to tan, medium to
		coarse, well sorted, well rounded, polished
		surface texture, loose, abundant oil
		staining, good inferred porosity, no
		fluorescence, no cut.
	10	<u>CALCAREOUS SILTSTONE</u> : Medium grey to speckled
		green, glauconite, micaceous, trace siderite,
		blocky, firm to moderately hard.

Depth	<u>%</u>	Description
2030	100	<u>SANDSTONE</u> : As above, 40% residual oil
		stained, 60% medium to coarse, clear to
		translucent, subangular to rounded, clean and
		loose, good
		to very good inferred porosity, no
		fluorescence.
	Trace	CALCAREOUS SILTSTONE: As above.
	Trace	<u>COAL</u> : Black, subvitreous, silty, blocky,
		hard.
2035	95	<u>SANDSTONE</u> : As above, 30% oil stained, trace
		pyrite adhering to grains, loose, very good
		inferred porosity, no fluorescence, no cut.
	5	SILTSTONE: Medium grey, micaceous, sideritic
		in part, common pyrite and glauconite,
		calcareous, blocky, firm to moderately hard.
2040	90	<u>SANDSTONE</u> : As above, 10% oil stained, very
		good inferred porosity, no fluorescence.
	10	<u>SILTSTONE</u> : As above.
2045	100	SANDSTONE: As above, 5% oil stained, no
		fluorescence.
	Trace	<u>SILTSTONE</u> : As above.
	Trace	<u>COAL</u> : As above.
2050	100	SANDSTONE: As above, 5% oil stained, becoming
		subangular to subrounded with depth, common
		pyrite, very good inferred porosity, no
		fluorescence.
	Trace	<u>SILTSTONE</u> : As above

.

Depth	<u>%</u>	Description
	Trace	<u>COAL</u> : As above.
2055	85	SANDSTONE: Light grey, clear to translucent,
		fine to coarse, predominantly medium,
		subangular to well rounded, predominantly
		subangular to subrounded, loose and clean,
		trace oil strained, medium to coarse grains.
		good to very good inferred porosity, no
		fluorescence.
	10	SILTSTONE: Light to medium brown,
		homogeneous, trace siderite in part, blocky
		to subfissile, firm.
	5	COAL: Black, subvitreous, subconchoidal,
		platy in part, brittle, hard.
2060	80	SANDSTONE: Fine to coarse, poorly sorted,
		angular to subrounded, common well rounded
		medium to coarse quartz grains, loose and
		clean, trace pyrite, very good inferred
		porosity, no fluorescence.
	20	<u>COAL</u> : As above.
	Trace	<u>SILTSTONE</u> : As above.
2065	70	SANDSTONE: As above, trace muscovite, very
		good inferred porosity, no fluorescence.
	30	<u>COAL</u> : As above.
2070	70	SANDSTONE: As above, very good inferred
		porosity, no fluorescence.

Lithology Descriptions

Depth	<u>%</u>	Description
2075	90	<u>SANDSTONE</u> : As above, very good inferred
		porosity, no fluorescence.
	10	<u>COAL</u> : As above.
2080	100	<u>SANDSTONE</u> : As above, medium to coarse,
		moderately sorted, loose and clean, very good
		inferred porosity, no fluorescence.
	Trace	<u>COAL</u> : As above, trace siderite.
2085	100	<u>SANDSTONE</u> : As above, very good inferred
		porosity, no fluorescence.
	Trace	<u>COAL</u> : As above.
2090	100	<u>SANDSTONE</u> : As above, no fluorescence.
	Trace	<u>COAL</u> : As above.
		· · ·
2095	100	<u>SANDSTONE</u> : As above, medium to very coarse,
		common muscovite, very good inferred
		porosity, no fluorescence,.
	Trace	<u>COAL</u> : As above.
2100	100	SANDSTONE: As above, commonly well rounded
		medium to coarse grains, very good inferred
		porosity, no fluorescence.
2105	100	SANDSTONE: As above, common bit fractured
		grains, very good inferred porosity, no

fluorescence.

Lithology Descriptions

Depth	<u>%</u>	Description
2110	100	SANDSTONE: As above, medium to coarse, very
		good inferred porosity, no fluorescence.
2115	100	<u>SANDSTONE</u> : As above, common bitumen staining,
		very good inferred porosity, no fluorescence.
2120	100	SANDSTONE: As above, rare bitumen staining,
		rare medium to coarse well rounded grey chert
		grains, very good inferred porosity, no
		fluorescence.
2125	100	<u>SANDSTONE</u> : As above, becoming very coarse,
		abundant bit fractured grains/pebbles,
		excellent inferred porosity, no fluorescence.
2130	100	SANDSTONE: As above, rare aggregates of fine
		to very coarse quartz grains with strong
		siliceous cement, fair to good visual
		porosity, no fluorescence.
2135	100	SANDSTONE: As above, trace aggregates as
		above, rare medium grey chert grains, good to
		very good inferred porosity, no fluorescence.
2140	60	SANDSTONE: As above, minor fine grains, dirty
		(?carbonaceous or bitumen stained), rare
		<pre>plagioclaze, common muscovite, poor inferred</pre>

porosity, no fluorescence.

Lithology Descriptions

<u>Depth</u>	<u>%</u>	Description
	40	<u>SILTSTONE</u> : Brown, argillaceous, carbonaceous,
		grading to silty coal in part, abundant
		micromica, blocky to subfissile, firm.
2145	60	SANDSTONE: As above, medium to very coarse.
		subangular to well rounded, loose and clean.
		trace bitumen staining, good inferred
		porosity, no fluorescence.
	40	<u>SILTSTONE</u> : Medium brown to black,
		carbonaceous, argillaceous, coal inclusions
		and laminae, slightly waxy texture, blocky to
		subfissile, firm.
2150	90	COAL: Black, subvitreous to vitreous, hackly
		to platy, brittle, hard.
	10	SILTSTONE: Medium to dark brown, as above.
	10 Trace	<u>SILTSTONE</u> : Medium to dark brown, as above. <u>SANDSTONE</u> : As above.
2155		
2155	Trace	<u>SANDSTONE</u> : As above.
2155	Trace 50	<u>SANDSTONE</u> : As above. <u>COAL</u> : As above.
2155	Trace 50	<u>SANDSTONE</u> : As above. <u>COAL</u> : As above. <u>SILTSTONE</u> : As above, arenaceous laminae in
2155	Trace 50 50	<u>SANDSTONE</u> : As above. <u>COAL</u> : As above. <u>SILTSTONE</u> : As above, arenaceous laminae in part.
2155 2160	Trace 50 50	<u>SANDSTONE</u> : As above. <u>COAL</u> : As above. <u>SILTSTONE</u> : As above, arenaceous laminae in part.
	Trace 50 50 Trace	<u>SANDSTONE</u> : As above. <u>COAL</u> : As above. <u>SILTSTONE</u> : As above, arenaceous laminae in part. <u>SANDSTONE</u> : As above.

fluorescence.

matrix, poor inferred porosity, no

<u>SAWBELLY-1</u>

Lithology Descriptions

Î

Depth	<u>%</u>	Description
	40	SILTSTONE: As above, common arenaceous
		laminae, trace siderite cement.
	Trace	<u>COAL</u> : As above.
2165	60	<u>SANDSTONE</u> : As above, common muscovite, common
		inferred silty/argillaceous matrix, loose,
		poor inferred porosity, no fluorescence.
	40	<u>SILTSTONE</u> : As above.
2170	80	<u>SANDSTONE</u> : As above, trace very fine ground
		aggregates with abundant muscovite mica,
		moderate silica cement, firm to moderately
		hard, poor to very poor visual porosity, no
		fluorescence.
	10	<u>SILTSTONE</u> : As above.
	10	<u>COAL</u> : As above.
2175	90	<u>SANDSTONE</u> : As above, medium to coarse, fair
		inferred porosity, no fluorescence.
	5	<u>SILTSTONE</u> : As above.
	5	<u>COAL</u> : As above.
2180	100	<u>SANDSTONE</u> : As above, medium to coarse, loose
		and clean good inferred porosity, no
		fluorescence.
	Trace	<u>SILTSTONE</u> : As above.
	Trace	<u>COAL</u> : As above.

<u>SAWBELLY-1</u>

F

Depth	<u>%</u>	Description
2185	100	<u>SANDSTONE</u> : As above, rare lithics, good
		inferred porosity, no fluorescence.
2190	100	SANDSTONE: As above, good inferred porosity,
		no fluorescence.
2195	100	<u>SANDSTONE</u> : As above, medium to very coarse,
		common bitumen fractured grains, generally
		subangular to subrounded, good inferred
		porosity, no fluorescence.
2200	100	<u>SANDSTONE</u> : As above, common kaolinite, very
		good inferred porosity, no fluorescence.
2205	100	<u>SANDSTONE</u> : very light grey, translucent to
		transparent quartz grains, medium to very
		coarse, rare feldspar, common fractured
		grains, loose quartz, subangular to
		occasional subrounded, moderately sorted,
		trace to moderately weak silica cement, nil
		matrix, trace lithic grains and carbonaceous
		detritus, good inferred porosity, no
		fluorescence.
2210	100	<u>SANDSTONE</u> : As above, rare trace pyrite
		cement.
2215	100	<u>SANDSTONE</u> : As above, including very fine to
		fine grains.
	Trace	SILTSTONE

Lithology Descriptions

Depth	<u>%</u>	Description
2220	60	<u>SANDSTONE</u> : As above, dominant light to very
		light brown grey.
	20	SILTSTONE: Light to dominantly dark brown,
		very argillaceous, moderately carbonaceous
		flecks and coal microlaminae, trace to
		moderate silica to very fine quartz, rare
		fine quartz, firm to moderately hard,
		subfissile.
	20	COAL: Very dark brown, grey to black, dull to
		occasional subvitreous lustre, moderate to
		very silty, moderately hard, angular to
		occasional subconchoidal fracture.
2225	60	<u>SANDSTONE</u> : Light grey loose translucent
		quartz grains, medium to occasionally very
		coarse, subrounded to occasional subangular,
		moderately sorted, trace silica cement, trace
		to occasionally moderate argillaceous matrix.
		trace carbonaceous/coal detritus, rare
		pyrite, loose quartz grains, fair to good
		inferred porosity, no fluorescence.
	30	<u>SILTSTONE</u> : As above.
	10	<u>COAL</u> : As above.
2230	70	<u>SANDSTONE</u> : As above.
	30	<u>SILTSTONE</u> : As above.
2235	100	<u>SANDSTONE</u> : Very light to light grey,
		translucent loose quartz grains, medium to

I

Ì

Depth	<u>%</u>	Description
		coarse, occasional very coarse, subrounded to
		angular, moderately sorted, moderately strong
		silica cement, trace argillaceous and
		carbonaceous matrix, trace lithic grains and
		carbonaceous detritus, good inferred
		porosity, no fluorescence.
	Trace	SILTSTONE
2240	90	<u>SANDSTONE</u> : As above, common coarse to very
		coarse.
	10	SILTSTONE
2245	40	<u>SANDSTONE</u> : As above, medium to very coarse,
		common bit fractured grains, fair inferred
		porosity, no fluorescence.
	60	<u>SILTSTONE: Dark brown to black</u> , carbonaceous,
		grades to coal, common coal fragments and
		laminae, waxy texture, blocky to subfissile,
		firm to moderately hard.
2250	100	SILTSTONE: As above, common sideritic
		laminae.
	Trace	<u>SANDSTONE</u> : As above.
2255	90	SILTSTONE: Brown carbonaceous, as above,
		becoming more argillaceous, waxy (keragenous)
		texture, subfissile, firm to moderately hard.
	10	<u>SANDSTONE</u> : As above.

Lithology Descriptions

1

<u>Depth</u>	<u>%</u>	Description
2260	90	<u>SILTSTONE</u> : Dark grey to dark brown,
		carbonaceous in part, predominantly
		arenaceous with argillaceous matrix,
		micromica, blocky, firm to moderately hard.
	10	SANDSTONE: As above, no fluorescence.
2265	80	<u>SILTSTONE</u> : As above.
	20	SANDSTONE: As above, loose, medium to very
		coarse, fair inferred porosity, no
		fluorescence.
2266	100	<u>COAL</u> : black, vitreous to subvitreous, common
(spot sample)		amber, blocky to subconchoidal, brittle,
		hard.
2270	80	<u>SILTSTONE</u> : As above.
	20	<u>SANDSTONE</u> : As above, no fluorescence.
2275	90	SILTSTONE: Light brown, arenaceous, grades to
		very fine sandstone, common brown
		carbonaceous flecks, trace argillaceous
		carbonaceous flecks, trace argillaceous matrix, sideritic cement, blocky to sucrosic.
		_
	10	matrix, sideritic cement, blocky to sucrosic.
		matrix, sideritic cement, blocky to sucrosic. firm to hard. <u>SANDSTONE</u> : As above, no fluorescence.
2280	10 90	<pre>matrix, sideritic cement, blocky to sucrosic. firm to hard. <u>SANDSTONE</u>: As above, no fluorescence. <u>SILTSTONE</u>: Medium brown, carbonaceous,</pre>
2280		<pre>matrix, sideritic cement, blocky to sucrosic. firm to hard. <u>SANDSTONE</u>: As above, no fluorescence. <u>SILTSTONE</u>: Medium brown, carbonaceous, argillaceous, waxy texture, common coal</pre>
2280		<pre>matrix, sideritic cement, blocky to sucrosic. firm to hard. <u>SANDSTONE</u>: As above, no fluorescence. <u>SILTSTONE</u>: Medium brown, carbonaceous,</pre>

.

Î

10 <u>SANDSTONE</u> : As above, no	o fluorescence.
2285 90 <u>SILTSTONE</u> : As above, an	renaceous in part.
10 <u>SANDSTONE</u> : As above.	
2290 90 <u>SILTSTONE</u> : As above, cr	ream arenaceous laminae
with white argillaceous	s matrix.
10 <u>SANDSTONE</u> : As above, pl	lus trace very fine to
fine loose clean quartz	z grains, fair to poor
inferred porosity, no f	fluorescence.
2295 90 <u>SILTSTONE</u> : As above, th	ninly interbedded,
carbonaceous, argillace	eous, arenaceous.
10 <u>COAL</u> : As above.	
Trace <u>SANDSTONE</u> : As above, no	o fluorescence.
2300 100 <u>SILTSTONE</u> : As above, pr	redominantly medium
brown, carbonaceous.	
Trace <u>COAL</u> : As above.	
Trace <u>SANDSTONE</u> : As above pre	edominantly very fine
to medium, loose and cl	lean, poor inferred
porosity, no fluorescer	nce.
2305 100 <u>SILTSTONE</u> : As above, pr	redominantly medium
brown, carbonaceous, ab	oundant light grey,
calcareous, common side	erite.
Trace <u>COAL</u> : As above.	
Trace <u>SANDSTONE</u> : As above, no	o fluorescence.

Lithology Descriptions

Depth	<u>%</u>	Description
2310	100	<u>SILTSTONE</u> : Light grey, argillaceous,
		calcareous, common to abundant intraclasts
		(intraformational breccia) well rounded
		siltstone clasts in siltstone matrix, blocky,
		firm to moderately hard.
	Trace	<u>COAL</u> : As above.
	Trace	<u>SANDSTONE</u> : As above.
2315	90	<u>SILTSTONE</u> : Light grey, argillaceous,
		calcareous, rare forams, sponge spicules,
		shell fragments, intraformational breccia,
		blocky, firm to moderately hard.
	5	<u>COAL</u> : As above, cavings.
	5	SANDSTONE: As above, cavings.
2320	80	<u>SILTSTONE</u> : As above.
	20	<u>CLAYSTONE</u> : Medium green grey, as above,
		cavings.
2325	70	<u>SILTSTONE</u> : As above.
	30	<u>CLAYSTONE</u> : As above, (cavings)
2330	70	SILTSTONE: Light to dominantly medium dark
		brown, moderate to very argillaceous, non to

brown, moderate to very argillaceous, non to occasional moderately calcareous, trace to moderate carbonaceous flecks, occasional carbonaceous/coal microlaminae, trace micromica, rare silty to very fine quartz, trace nodules and disseminated pyrite, firm to occasionally moderately hard, subfissile.

<u>SAWBELLY-1</u>

Lithology Descriptions

Depth	<u>%</u>	Description
	30	<u>CLAYSTONE</u> : Light to medium green grey,
		moderately calcareous, silty in part, trace
		nodules and disseminated pyrite, firm to
		moderately hard, subfissile.
2335	60	SILTSTONE: As above, very arenaceous in part.
	30	SANDSTONE: Off white to light grey brown,
		opaque, very fine to fine, common silt size
		quartz, subrounded, moderately well sorted.
		moderately calcareous and dolomite cement,
		moderate to common argillaceous matrix, trace
		to moderately carbonaceous flecks and
		feldspar, trace micromica and pyrite, friable
		to moderately hard, very poor visual
		porosity, 10% moderately bright yellow
		mineral fluorescence, no cut or crush cut.
	10	<u>CLAYSTONE</u> : As above.
2340	60	<u>SILTSTONE</u> : As above.
	40	SANDSTONE: As above, with 30% mineral
		fluorescence, as above.
	Trace	COAL
2345	80	SILTSTONE
	20	<u>SANDSTONE</u> : As above, with 10% fluorescence
		(no cut or crush cut).
2350	70	<u>SILTSTONE</u> : As above.

Depth	<u>%</u>	Description
	20	SANDSTONE: As above with 10% fluorescence (no
		cut).
	10	CLAYSTONE: Medium to light grey, grades to
		siltstone, calcareous, common forams and
		calcareous fragments, rare glauconite
		?(cavings).
2355	70	SILTSTONE: Light to dark brown, dominantly
		medium brown, soft to firm, common
		carbonaceous flecks and laminae, grades to
		coal, blocky to subfissile.
	20	<u>CLAYSTONE</u> : As above.
	5	COAL: Black to dark brown, subconchoidal
		fracture, hard, brittle.
	5	<u>SANDSTONE</u> : As above with 5% fluorescence (no
		cut).
	Trace	<u>PYRITE</u> :
2360	75	<u>SILTSTONE</u> : As above.
	20	CLAYSTONE: As above, contains rare pyrite.
	5	<u>COAL</u> : As above.
	Trace	SANDSTONE: As above with 2% Fluorescence (no
		cut).
2365	80	SILTSTONE: Light brown to dark brown.
		Dominantly medium brown, predominantly soft,
		common carbonaceous flecks and laminae,
		argillaceous, grades to coal, amorphous to
		blocky.
	20	<u>CLAYSTONE</u> : As above (cavings).

Lithology Descriptions

Depth	<u>%</u>	Description
2365 cont.	Trace	<u>COAL</u> : As above.
	Trace	<u>SANDSTONE</u> : As above, trace pyrite.
2370	20	SILTSTONE: As above, predominantly dark
		brown, vary carbonaceous, grades to coal.
	Trace	<u>CLAYSTONE</u> : As above (carvings).
	20	SANDSTONE: (Type 1): Composed loose quartz
		grains, transparent to translucent, rare
		milky grains, very poorly sorted, very fine
		to coarse grained, sub-angular to
		sub-rounded, moderate to high sphericity,
		fair to good inferred visual porosity, no
		shows.
	Trace	SANDSTONE: (Type 2): As above, very fine
		grained, white argillaceous matrix, sucrosic
		texture, micromica and carbonaceous in part,
		poor inferred porosity, no shows, trace
		mineral fluorescence.
	60	COAL: Black to dark brown, as above.
2375	30	SILTSTONE: Light to dark brown, dominant
		medium brown composed quartz grains, mica
		(white), feldspar and carbonaceous flecks,
		argillaceous matrix, firm to soft, dominantly
		soft, grades to coal, blocky to subfissile,
		very poor visual porosity, no fluorescence
		but some cuttings produced faint pale yellow
		crush cut.

<u>CLAYSTONE</u>: As above, very calcareous, grades to siltstone.

70

•

Î

I

Lithology Descriptions

<u>Depth</u>	<u>%</u>	Description
2375 cont.	Trace	<u>SANDSTONE</u> : (Type 1): As above, no shows.
	Trace	SANDSTONE: (Type 2): As above, no shows.
		Orange-gold mineral fluorescent - no cut
		(trace).
	Trace	<u>COAL</u> : As above.
2380	35	<u>SILTSTONE</u> : As above, trace pyrite.
	60	<u>COAL</u> : As above.
	Trace	<u>SANDSTONE</u> : (Type 1): As above.
	5	<u>SANDSTONE</u> : (Type 2): Composed, clear to
		translucent quartz grains (aggregates), mica
		(white), rare feldspar and carbonaceous
		flecks, grain supported, fine grained,
		moderate to well sorted, variable white clay
		<pre>matrix (5-20%), siliceous cement, grains</pre>
		subangular to subrounded, moderate to high
		sphericity, poor visual porosity, no shows.
	Trace	<u>COAL</u> : As above.
2385	35	<u>SANDSTONE</u> : (Type 1) Loose quartz grains,
		Translucent to transparent, predominantly
		medium grained moderate sorted, grains
		subangular to subrounded, moderate high
		sphericity, no visual cement or matrix, good
		to very good visual porosity, no shows.
	10	<u>SILTSTONE</u> : As Above.
	25	<u>CLAYSTONE</u> : As Above, trace calcite.

.

I

Lithology Descriptions

Depth	<u>%</u>	Description
2385 cont.	30	<u>COAL</u> : Black to dark brown, grades to
		siltstone, earthy to vitreous, Sub-conchoidal
		fracture in part, disseminated pyrite common
		(partly fromboidal), blocky, trace to common
		amber, pale yellow to orange in colour,
		brilliant blue white fluorescence.
	·	
2390	20	<u>SANDSTONE</u> : (Type 1): As above.
	Trace	<u>SILTSTONE</u> : As above.
	Trace	<u>CLAYSTONE</u> : As above.
	80%	<u>COAL</u> : As above, vitreous lustre and number of
		grains with sub-conchoidal fracture, common
		to trace amber, coal, grades in part to
		carbonaceous siltstone, has no fluorescence
		but does produce a pale yellow/green crush
		cut and moderate bright pale yellow/white
		discontinuous residual ring.
2395	10	<u>SANDSTONE</u> : (Type 2): Fine grain aggregate
		composed chiefly of quartz in argillaceous
		matrix moderately well sorted, grain
		supported, sucrosic texture, subangular to
		subrounded moderately high sphericity,
		friable, rare mica, common carbonaceous
		flecks and laminae, very poor visual
		porosity, no shows.
	Trace	<u>SILTSTONE</u> : As above.
	Trace	<u>CLAYSTONE</u> : As above.
	Trace	<u>SANDSTONE</u> : (Type 1): As above, no shows.
	90	<u>COAL</u> : As above.

Lithology Descriptions

Depth	<u>%</u>	Description
2400	70	<u>SANDSTONE</u> : (Type 2): White to light grey.
		buff to light brown, as above, grades into
		siltstone, variable white clay matrix, common
		carbonaceous flecks and laminae,
		predominantly soft to friable, grain
		supported, poor visual porosity, no shows.
	20	SILTSTONE: As above, grades to Type 2
		sandstone.
	10	<u>CLAYSTONE</u> : As above.
	Trace	<u>SANDSTONE</u> : (Type 1): As above.
	Trace	<u>COAL</u> : As above, trace pyrite.
2405	60	SANDSTONE: (Type 2): As above, no shows
		(Trace dull yellow fluorescence - calcite),
		trace pyrite encrusted aggregates.
	20	<u>SILTSTONE</u> : As above.
	20	<u>CLAYSTONE</u> : Medium grey, very calcareous, rare
		forams and fossil fragments, firm to soft.
	Trace	<u>SANDSTONE</u> : (Type 1): As above, no shows.
	Trace	<u>COAL</u> : As above, commonly pyrite encrusted.
2410	70	<u>SANDSTONE</u> : (Type 2): As above some cuttings

<u>SANDSTONE</u>: (Type 2): As above some cuttings show interbedded laminae of fine sandstone and siltstone (alternating fawn & medium brown), argillaceous in part, soft to firm, blocky to subfissile.

v

Lithology Descriptions

Depth	<u>%</u>	Description
2410 cont.	10	SILTSTONE: Light brown to medium brown,
		grades into carbonaceous siltstone.
	15	<u>CLAYSTONE</u> : As above.
	5	SANDSTONE: (Type 1): Composed loose quartz
		grains, translucent to transparent, fine to
		medium grained, moderate to poorly sorted,
		Subangular to subrounded, moderate to high
		sphericity, some of the finer grains may be
		from dissagg. type-1 sandstone, good inferred
		porosity.
	Trace	<u>COAL</u> : As above.

2415	85	<u>SANDSTONE</u> : (Type 1): Composed loose quartz
		grains, clear to translucent, predominantly
		fine to medium grained, subangular to
		subrounded, moderate to high sphericity,
		moderately sorted, possible small amount of
		white clayey matrix but most washed off
		disaggregated grains, good to very good
		visual porosity.
	5	<u>SANDSTONE</u> : (Type 2): As above.
	5	<u>SILTSTONE</u> : As above.
	5	<u>CLAYSTONE</u> : As above.
2420	5	SANDSTONE: (Type 1): As above, no shows.

50

<u>SANDSTONE</u>: (Type 1): As above, no shows. <u>SANDSTONE</u>: (Type 2): Aggregates composed primarily quartz, fine grained, grain supported, moderately to well sorted,

<u>SAWBELLY-1</u>

Lithology Descriptions

<u>Depth</u>	<u>%</u>	Description
2420 cont.	_	sucrosic texture, white clayey matrix
		(variable amount), poor visual porosity, no
		shows, trace dull yellow mineral
		fluorescence.
	30	<u>SILTSTONE</u> : As above.
	15	<u>CLAYSTONE</u> : As above.
	Light Trace	<u>COAL</u> : As above.
2425	20	SILTSTONE: As above, some cuttings show
		interlaminated with fine grain sandstone,
		commonly micromica.
	5	SANDSTONE: (Type 2): As above, no shows.
	75	COAL: Predominately black, sub-vitreous
		lustre, sub-conchoidal fracture in part,
		blocky, very hard, brittle, 3 cuttings with
		amber to bright blue white fluorescence.
	Trace	<u>CLAYSTONE</u> : As above.
	Trace	SANDSTONE: (Type 1): As above, no shows.
2430m	45	<u>SILTSTONE</u> : As above.
	40	<u>SANDSTONE</u> : (Type 2): As above.
	5	<u>SANDSTONE</u> : (Type 1): As above.
	10	<u>CLAYSTONE</u> : As above.
	Trace	<u>COAL</u> : As above.
2435	80	SILTSTONE: Light to Medium brown, Very
		argillaceous in part composed quartz mica and
		carbonaceous fragments and laminae,

arenaceous in part grading to sandstone (Type

Lithology Descriptions

Depth	<u>%</u>	Description
2435 cont.		2), soft to firm but predominantly soft,
		blocky to subfissile, no shows.
	10	<u>SANDSTONE</u> : (Type 2): As above, some cuttings
		show interbedding with siltstone, sucrosic
		texture, no shows, trace dull yellow mineral
		fluorescence.
	10	<u>CLAYSTONE</u> : As above.
	Trace	<u>COAL</u> : As above.
2440m	90	<u>SILTSTONE</u> : Light brown to fawn to medium
		brown, increasingly argillaceous, grades to
		claystone, less carbonaceous flecks and
		laminae in claystone.
	10	<u>CLAYSTONE</u> : As above, very calcareous,
		continued cavings from Gippsland Limestone $\&$
		especially Lakes Entrance.
	Trace	<u>SANDSTONE</u> : (Type 2): As above, trace pyrite.
	Trace	<u>COAL</u> : As above.
2445	50	<u>SANDSTONE</u> : (Type 2): Aggregates of quartz
		grains, fine grained, subangular to
		subrounded, moderate to high sphericity,

40

cuttings with greater carbonaceous content.

moderate to well sorted, argillaceous matrix

to white to fawn, micromica in places, common

carbonaceous flecks/laminae, trace pyrite

siltstone, poor visual porosity, no shows.

<u>SILTSTONE</u>: As above, common darker brown

encrustations on sandstone, grades to

<u>SAWBELLY-1</u>

Lithology Descriptions

Depth	<u>%</u>	Description
2445 cont.	10	<u>CLAYSTONE</u> : As above.
	Trace	<u>COAL</u> : As above.
2450	60	<u>SANDSTONE</u> : (Type 2): As above with increasing
		clay content, passes into an argillaceous
		siltstone which is buff white, often speckled
		and very soft but still composed of fine
		grained to silt sized quartz grains set in a
		white clayey matrix, trace pyrite.
	35	SILTSTONE: As above, less of the claystone -
		dominantly siltstone.
	5	<u>CLAYSTONE</u> : As above.
	Trace	<u>COAL</u> : As above.
2455m	20	<u>SANDSTONE</u> : (Type 2): As above.
	20	<u>SILTSTONE</u> : As above.
	Trace	<u>CLAYSTONE</u> : As above.
	60	COAL: Black, waxy, dull but predominantly
		subvitreous, common sub-conchoidal fracture,
		hard, brittle.
2460m	35	<u>SANDSTONE</u> : (Type 2): As above, no shows.
	40	<u>SILTSTONE</u> : As above, grades to dispersive
		mudstone.
	Trace	<u>CLAYSTONE</u> : As above cavings.
	20	<u>COAL</u> : As above.
	5	<u>SANDSTONE</u> : (Type 1): Fine to medium grained,
		poorly sorted, loose, unconsolidated,
		subangular to subrounded, moderate
		<pre>sphericity, no visual cement/matrix,</pre>

Lithology Descriptions

Depth	<u>%</u>	Description
2460 cont.		fair to good visual porosity,
		no shows.
2465m	70	SANDSTONE: (Type 1): Loose, unconsolidated,
		quartz grains, translucent to transparent
		very fine to medium grained, predominantly
		fine grained, some of the grains may be from
		disaggregated Type 2 sandstone, subangular to
		subrounded, moderate to high sphericity, poor
		to moderate sorting, no obvious
		cement/matrix, good visual porosity, no
		shows.
	20	<u>SANDSTONE</u> : (Type 2): As above, no shows.
	10	<u>SILTSTONE</u> : As above.
	Trace	<u>CLAYSTONE</u> : As above.
	Light Trace	<u>COAL</u> : As above.
2470m	60	<u>SANDSTONE</u> : (Type 1): As above, some small
		aggregates held together by white clayey
		matrix present, good to fair visual porosity.
	10	<u>SANDSTONE</u> : (Type 2): As above, with
		increasing clay content becomes claystone
		with some quartz grains, complete gradation
		between argillaceous sandstone, siltstone and
		claystone, poor visual porosity.
	30	<u>SILTSTONE</u> : As above.
	Trace	<u>COAL</u> : Dark brown to black, grades into
		carbonaceous siltstone, trace pyrite.

Lithology Descriptions

Depth	<u>%</u>	Description
2470 cont.	Trace	<u>CLAYSTONE</u> : As above.
2475m	70	SANDSTONE: (Type 1): Loose, unconsolidated
		quartz grains, translucent to transparent,
		fine to medium grained, subangular to
		subrounded, poor to moderately sorted,
		possible small amount of white clay matrix,
		no cement, good visual porosity, no shows.
	10	SANDSTONE: (Type 2): As above, no shows.
	20	SILTSTONE: As above, grades to claystone,
		claystone off white, very soft - dispersive
		in part, resembles rock flour, argillaceous
		to common carbonaceous fragments.
	Trace	<u>CLAYSTONE</u> : As above.
	Trace	<u>COAL</u> : As above.
2480m	85	SANDSTONE: (Type 1): Loose, unconsolidated,
		quartz, translucent to transparent, medium to
		coarse, predominantly subangular, poor to
		moderately sorted, little or no matrix, no
		cement, good to very good visual porosity, no
		shows.
	5	SANDSTONE: (Type 2): As above, no shows.
	10	<u>SILTSTONE</u> : As above.
	Trace	<u>CLAYSTONE</u> : As above.
	Trace	<u>COAL</u> : As above.

2485 75 <u>SANDSTONE</u>: (Type 1): As above, medium to coarse grained, have either very poorly

.

ļ

Ì

Lithology Descriptions

Depth	<u>%</u>	Description
2485 cont.		sorted sand or two friable sands one medium
		to coarse the other fine grained, good to
		very good visual porosity.
	5	<u>SANDSTONE</u> : (Type 2): As above.
	20	<u>SILTSTONE</u> : As above.
	Trace	<u>CLAYSTONE</u> : As above.
	Trace	<u>COAL</u> : As above.
2490	90	SANDSTONE: (Type 1): As above, fine grained
		sand present as well - loose, good to very
		good visual porosity.
	Trace	SANDSTONE: (Type 2): As above, trace pyrite.
	10	SILTSTONE: As above, grading to claystone.
	Trace	<u>CLAYSTONE</u> : As above.
	Trace	<u>COAL</u> : As above.
2495	10	SANDSTONE: (Type 1): As above, no shows.
	30	SANDSTONE: (Type 2): Predominantly fine
		grained, quartzose, translucent to
		transparent, moderate to well sorted, white
		to grey argillaceous matrix, grain supported,
		soft to friable, common carbonaceous flecks
		and laminae, grades to siltstone, poor visual
		porosity, no shows.
	55	<u>SILTSTONE</u> : As above.
	Trace	<u>CLAYSTONE</u> : As above.
	5	<u>COAL</u> : As above.

Lithology Descriptions

Ĩ

<u>Depth</u>	<u>%</u>	Description
-		
2500	Trace	<u>SANDSTONE</u> : (Type 1): As above.
	20	<u>SANDSTONE</u> : (Type 2): As above.
	30	SILTSTONE: Grades to coal, dark brown to
		light brown to fawn.
	50	<u>COAL</u> : Dark brown to black,
		subvitreous/earthy, rare subconchoidal
		fracture, silty in part, common disseminated
		pyrite.
	Trace	<u>CLAYSTONE</u> : As above.
2505	Trace	SANDSTONE: (Type 1): As above, only scattered
		individual quartz grains.
	20	<u>SANDSTONE</u> : (Type 2): As above.
	70	<u>SILTSTONE</u> : As above.
	Trace	<u>CLAYSTONE</u> :
	10	COAL: As above, coals and carbonaceous
		siltstone still give pale to bright yellow
		crush cut.
2510	Trace	<u>SANDSTONE</u> : (Type 1): As above.
	10	<u>SANDSTONE</u> : (Type 2): Fawn to light grey, fire
		grained quartz in aggregates, sucrosic
		texture, soft to friable, composed of
		individual fine quartz grains probably from
		disaggregated cuttings, argillaceous matrix,
		poor visual porosity.
	20	<u>SILTSTONE</u> : As above, soft, dispersive in
		part, grades to claystone.
	70	<u>COAL: Black, waxy to subvitreous, common</u>

Ĩ

Lithology Descriptions

.

Depth	<u>%</u>	Description
2510m cont.		sub-conchoidal fracture, hard, brittle,
		disseminated pyrite.
2515m	Trace	<u>SANDSTONE</u> : (Type 1): As above, no shows.
	20	<u>SANDSTONE</u> : (Type 2): As above, trace
		calcite/dolomite cement, no shows, dull
		yellow mineral fluorescence.
	20	<u>SILTSTONE</u> : As above.
	60	<u>COAL</u> : As above.
2520m	10	SANDSTONE: (Type 2): As above, some cuttings
		show interbedding with siltstone, off white
		to grey, trace pyrite, 2% dull yellow/gold
		mineral fluorescence.
	20	<u>SILTSTONE</u> : As above.
	70	<u>COAL:</u> As above, trace bright yellow to white
		fluorescence (amber).
2525m	20	<u>SANDSTONE</u> : (Type 2): As above, < 2% dull
		yellow to orange mineral fluorescence, no
		shows.
	60	<u>SILTSTONE</u> : As above.
	20	<u>COAL:</u> Less vitreous than sample above, silty,
		rare sub-conchoidal fracture.
2530m	20	<u>SANDSTONE</u> : (Type 2): As above, common
		irregular grains, trace carbonaceous laminae,
		trace dull yellow to orange mineral
		fluorescence.
	50	<u>SILTSTONE</u> : As above.

-

Lithology Descriptions

Depth	<u>%</u>	Description
2530m cont.	30	COAL: As above, trace yellow to white
		fluorescence (amber).
2535m	40	SANDSTONE: (Type 2): As above, opaque white
		fine grained grains probably feldspar (rare),
		carbonaceous matrix seemingly reworked,
		rounded fragments as well as irregular shapes
		and laminae, trace pyrite, poor visual
		porosity, interbedded with siltstone in part.
	40	SILTSTONE: Light brown to dark brown, very
		argillaceous in part, carbonaceous, soft to
		firm, blocky to subfissile, no fluorescence
		but definite crush cut (pale yellow to white
		colour), trace residual ring.
	20	<u>COAL</u> : As above.
2540m	60	<u>SILTSTONE</u> : Becoming very argillaceous, grades
		to claystone, dispersive, very soft, abundant
		free clay in sample.
	40	<u>SANDSTONE</u> : (Type 2): As above, becoming
		increasingly argillaceous, often totally
		unconsolidated, abundant fine grained free
		quartz grains and clay, very poor visual
		porosity, no shows.
	Trace	COAL:
2545	70	SILTSTONE: As above, cuttings more coherent,

<u>SILTSTONE</u>: As above, cuttings more coherent, still argillaceous, soft to firm, grades to claystone, blocky to subfissile, carbonaceous

1

20

Lithology Descriptions

Depth	<u>%</u>	Description
2545m cont.		composed of quartz and white mice (rare
		feldspar) in an argillaceous matrix.
	30	SANDSTONE: (Type 2): As above, moderately to
		highly argillaceous, no shows.
	Trace	<u>COAL</u> : As above.
2550m	90	SILTSTONE: Medium to predominantly brown,
		moderate to very argillaceous, trace to
		common silt - very fine quartz, carbonaceous
		in part, occasional coal microlaminae, trace
		micromica, soft to dominantly firm,
		subfissile.
	10	<u>SANDSTONE</u> : As above, dominantly very fine.
2555m	70	SILTSTONE: As above, slightly calcareous in
		part.
	30	SANDSTONE: Off white to medium grey brown,
		opaque, very fine to occasional fine, common
		silt size quartz, subrounded, moderately well
		sorted, trace to moderately calcareous
		cement, trace silica cement, trace to common
		silty matrix, moderately carbonaceous flecks
		and microlaminae, trace feldspar, firm to
		friable, very poor to nil visual porosity, no
		fluorescence.
	Trace	<u>COAL</u> : As above.
2560m	80	<u>SILTSTONE</u> : As above, becoming very
		argillaceous.
	0.0	

<u>SANDSTONE</u>: As above.

Lithology Descriptions

1

Ì

10

Depth	<u>%</u>	Description
2565m	90	<u>SILTSTONE</u> : As above.
	10	SANDSTONE: As above, common to abundant
		argillaceous matrix.
	Trace	<u>COAL</u> : As above.
2570m	70	SILTSTONE: As above, medium to dominant dark
		brown, occasional light brown, moderate to
		very argillaceous, slightly calcareous, trace
		to moderate silty to very fine quartz,
		slightly carbonaceous, trace micromica, rare
		pyrite, firm to moderately hard, sublimey to
		subfissile, interlaminated in part with
		sandstone and coal.
	30	SANDSTONE: As above, medium grey to medium
		grey brown, opaque, very fine to fine, common
		silt sized quartz, subrounded, moderately
		well sorted, trace calcareous and silica
		cement, poor pyrite cement, moderate to
		abundant argillaceous matrix, trace to
		moderate coal/carbonaceous detritus and
		microlaminae, rare feldspar and mica, friable
		to moderately hard, nil to poor visual
		porosity, no fluorescence.
	Trace	<u>COAL</u> : As above.
2575m	70	<u>SILTSTONE</u> : As above.
	20	<u>SANDSTONE</u> : As above.

<u>COAL</u>: Very dark brown/grey to black, dull to subvitrinite lustre, moderate to very silty,

Lithology Descriptions

Depth	<u>%</u>	Description
2575m cont.		rare subconchoidal fracture, blocky to
		occasionally platy, firm to moderately hard.
2580m	60	<u>SILTSTONE</u> : As above.
	40	<u>SANDSTONE</u> : As above.
2585m	50	<u>SILTSTONE</u> : As above.
	50	SANDSTONE: As above, becoming dominantly
		fine.
	Trace	<u>COAL</u> : As above.
2590m	70	SILTSTONE: Medium to dark grey brown,
		moderately to very argillaceous, non to
		slightly calcareous, grading in part to very
		fine sandstone, trace to moderate
		carbonaceous flecks, occasional coal
		microlaminae, trace micromica, trace nodular
		pyrite, firm to moderately hard, sublimey to
		subfissile.
	30	SANDSTONE: Light grey to medium grey brown,
		opaque to occasionally translucent, very fine
		to fine, rounded to subrounded, moderately
		well sorted, trace calcareous and silica
		cement, moderate to abundant argillaceous
		matrix, trace carbonaceous detritus, trace
		lithic grains and feldspar, friable to
		moderately hard, nil to very poor visual
		porosity, no fluorescence.

<u>COAL</u>: As above.

Trace

Lithology Descriptions

Depth	<u>%</u>	Description
2595m	80	<u>SILTSTONE</u> : As above.
	20	<u>SANDSTONE</u> : As above.
2600m	80	SILTSTONE: As above, abundantly argillaceous.
	20	SANDSTONE: As above, becoming very fine.
	Trace	COAL: Very dark grey to black, dull to
		subvitreous, occasional vitrinite lustre,
		argillaceous in part, angular to occasional
		subconchoidal fracture, blocky to platy,
		moderately hard.
2605m	70	SILTSTONE: Occasional light grey brown, as
		above.
	20	SANDSTONE: Occasional white argillaceous
		(kaolin?) matrix.
	10	<u>COAL</u> : As above.
2610m	80	SILTSTONE: Light brown to dark grey brown,
		dominantly medium brown, very argillaceous,
		trace to common silt sized carbonaceous
		flecks and quartz, occasional carbonaceous
		microlaminae, trace micromica, non to
		slightly calcareous, soft where very
		argillaceous to occasional moderately hard,

20

blocky to occasional subfissile. <u>SANDSTONE</u>: Off white to medium grey to medium grey brown, opaque, very fine to occasionally fine, common silt sized quartz grains, rounded to occasionally subangular,

Lithology Descriptions

<u>Depth</u>	<u>%</u>	Description
2610m cont.		moderately well sorted, trace calcareous and
		silica cement, argillaceous matrix, trace
		lithic grains and feldspar, trace
		carbonaceous flecks, rare carbonaceous
		microlaminae, trace feldspar and mica,
		friable, very poor visual porosity, no
		fluorescence.
2615m	40	SANDSTONE: (Type 2) Light to medium grey,
		medium brown, composed of very fine to fine
		quartz grains, mica (white), carbonaceous
		flecks and laminae and rare feldspar, common
		argillaceous matrix (5% to 40%), trace
		dolomite and silica cements, moderately to
		well sorted, friable to soft depending on
		clay content, poor to very poor visual
		porosity, no shows.
	50	SILTSTONE: As above, grades to coal.
	10	<u>COAL</u> : Black to dark brown, silty in part,
		dull greasy to subvitreous lustre,
		subconchoidal fracture in part, hard,
		brittle.
2620m	30	<u>SANDSTONE</u> : (Type 2): As above.
	60	<u>SILTSTONE</u> : As above.
	10	<u>COAL</u> : As above.
2625m	60	<u>SANDSTONE</u> : (Type 2): As above, greater
		percentage of sample contains dolomite

cement, those cuttings cemented by dolomite

Lithology Descriptions

1

Ĩ

I

2640

60

<u>Depth</u>	<u>%</u>	Description
2625m cont.		generally medium grey colour, trace pyrite,
		firm to hard, waxy lustre, trace dull yellow
		to gold, mineral fluorescence, no shows.
	40	<u>SILTSTONE</u> : As above.
	Trace	<u>COAL</u> : As above.
2630m	100	<u>SANDSTONE</u> : (Type 2): As above, trace of
		massive, microcrystalline and crystalline
		pyrite, less dolomite cement and slightly
		more argillaceous, trace dull yellow to gold
		mineral fluorescence, no shows.
	Trace	<u>COAL</u> : As above.
2635m	40	<u>SANDSTONE</u> : (Type 2): Light to medium grey,
		light to medium brown, friable to firm,
		composed dominantly of quartz, rare mica,
		trace feldspar and carbonaceous material,
		quartz grains subangular to subrounded,
		moderate to low sphericity, moderately well
		sorted, grain supported but variable, white
		to fawn argillaceous matrix, common dolomite
		cement, trace dull pale yellow to gold
		mineral fluorescence, poor to very poor
		visual porosity, no shows.
	60	<u>SILTSTONE</u> : As above.
	Trace	<u>COAL</u> : As above.

<u>SANDSTONE</u>: (Type 2): As above, trace pyrite, dolomite cement aggregates approximately 30% of total sample.

Lithology Descriptions

Depth	<u>%</u>	Description
2640m cont.	40	<u>SILTSTONE</u> : As above.
2645m	60	<u>CLAYSTONE</u> : Light to medium grey, very
		calcareous, trace forams, shell fragments,
		sponge spicules, calcareous fragments in
		argillaceous matrix, rare pyrite, firm
		(cavings).
	25	SILTSTONE: Light brown to dark brown,
		carbonaceous, micromica, silt sized quartz
		grains set in argillaceous matrix,
		carbonaceous flecks and laminae, grades to
		coal, soft to firm, predominantly soft,
		blocky to subfissile.
	10	SANDSTONE: (Type 2): Aggregates, light grey
		to light brown, buff, composed of very fine
		to fine grained quartz in argillaceous
		matrix, very argillaceous in part, dolomite
		and slight silica cement in part, common
		carbonaceous fragments and laminae, rare mica
		(white) and feldspar, blocky friable to firm,
		poor visual porosity (to very poor), trace
		mineral fluorescence.
	5	<u>COAL</u> : Black to dark brown, silty in part,
		subconchoidal fracture in part, blocky, hard,
		brittle.
	Trace	QUARTZ GRAINS: Fine to coarse.
	Trace	<u>PYRITE</u>: Nodular, disseminated fragments ,
		crystalline masses.

Lithology Descriptions

2660m

65

2645m cont. Trace AMBER: Bright blue white/yellow white fluorescence, amber to honey yellow colour white light. 2650m 80 CLAYSTONE: As above, cavings, trace	in
white light.	in
2650m 80 <u>CLAYSTONE</u> : As above, cavings, trace	
2650m 80 <u>CLAYSTONE</u> : As above, cavings, trace	
glauconite.	
15 <u>SILTSTONE</u> : As above.	
5 <u>SANDSTONE</u> : As above, trace pyrite.	
2655m 70 <u>SANDSTONE</u> : (Type 2): Light grey to fawn,	
light brown, composed of quartz grains,	
translucent to transparent, subangular to	
subrounded, very fine to fine grained, low	to
moderate sphericity, moderately sorted,	
common carbonaceous flecks and laminae, ra	ce
feldspar and white mica, white to light br	own
argillaceous matrix, trace granular and	
crystalline pyrite encrusting sandstone	
aggregates, approximately 10% dull pale	
yellow to gold mineral fluorescence	
(dolomitic cement), no shows, some aggrega	tes
pyrite encrusted (trace).	
20 <u>SILTSTONE</u> : As above, rare cuttings with	
pyrite veins.	
10 <u>CLAYSTONE</u> : As above, (cavings).	
Trace <u>COAL</u> : As above.	

<u>SANDSTONE</u>: (Type 2): As above, except greater percentage as loose, unconsolidated

Lithology Descriptions

Depth	<u>%</u>	Description
2660m cont.		grains or small aggregates of 3-4 grains held
		together by matrix, grain size medium to very
		fine, poorly sorted, very poor to fair visual
		porosity, trace dolomitic cement and mineral
		fluorescence, no shows.
	30	<u>SILTSTONE</u> : As above.
	5	<u>CLAYSTONE</u> : As above.
	Trace	<u>COAL</u> : As above.
2665m	50	SANDSTONE: As above, except less loose
		aggregates, grains fine to coarse.
	40	<u>SILTSTONE</u> : As above.
	10	<u>CLAYSTONE</u> : As above.
	Trace	<u>COAL</u> : As above.

2670

35

55

SANDSTONE: (Type 2): Light to medium grey, fawn to cream, occasionally light brown, very fine to fine grains, common carbonaceous fragments, rare feldspar and mica in argillaceous matrix (aggregates), moderately to poorly sorted, subangular to subrounded, very poor to poor visual porosity, very light trace dolomitic cement (dull yellow to gold mineral fluorescence), friable to hard predominantly friable.

<u>SILTSTONE</u>: Light brown to dark brown, predominantly medium brown, argillaceous and carbonaceous, predominantly composed of silt sized quartz grains and mica in argillaceous

Lithology Descriptions

<u>Depth</u>	<u>%</u>	Description
2670m cont.		matrix, carbonaceous matrix, blocky to
		subfissile, soft to firm, predominantly firm.
	10	<u>CLAYSTONE</u> : As above.
	Trace	<u>COAL</u> :
2675m	30	<u>SANDSTONE</u> : As above.
	60	<u>SILTSTONE</u> : As above.
	10	<u>CLAYSTONE</u> : As above.
	Trace	<u>COAL</u> : As above.
2680m	45	<u>SANDSTONE</u> : (type 2): As above, rare feldspar
		in part, well developed thin carbonaceous
		laminae in part.
	45	<u>SILTSTONE</u> : As above.
	10	<u>CLAYSTONE</u> : As above.
	Trace	<u>COAL</u> : Pyrite encrustations in part.
2685m	30	<u>SANDSTONE</u> : (Type 2): As above, trace pyrite.
	60	<u>SILTSTONE</u> : As above.
	10	<u>CLAYSTONE</u> : As above.
	Trace	<u>COAL</u> : As above.
2690m	45	<u>SANDSTONE</u> : (Type 2): Light grey to fawn,

SANDSTONE: (Type 2): Light grey to fawn, light brown, aggregates of quartz, very fine to predominantly fine grained, argillaceous in part, quartz subangular to subrounded, moderate to low sphericity, moderately sorted, variable amount argillaceous matrix (white to light brown), dolomitic cement in

Lithology Descriptions

Depth	<u>%</u>	Description
2690m cont.		places, friable to firm/hard (if cemented)
		very poor to poor visual porosity, very light
		trace dull yellow to gold mineral
		fluorescence, no shows, trace pyrite.
	45	<u>SILTSTONE</u> : As above.
	10	<u>CLAYSTONE</u> : As above.
	Trace	<u>COAL</u> : As above.
2695m	40	<u>SANDSTONE</u> : (Type 2): As above, very
		argillaceous in part, no shows, trace pyrite.
	55	<u>SILTSTONE</u> : As above, very argillaceous in
		part.
	5	<u>CLAYSTONE</u> : As above.
	Trace	<u>COAL</u> : As above, very light trace amber.
2700m	10	SANDSTONE: Quartz grains and aggregates, fine
2700m	10	<u>SANDSTONE</u> : Quartz grains and aggregates, fine to coarse grained, translucent to
2700m	10	
2700m	10	to coarse grained, translucent to
2700m	10	to coarse grained, translucent to transparent, subangular to subrounded,
2700m	10	to coarse grained, translucent to transparent, subangular to subrounded, moderate to low sphericity, poorly sorted,
2700m	10	to coarse grained, translucent to transparent, subangular to subrounded, moderate to low sphericity, poorly sorted, white argillaceous matrix in part, quartz
2700m	10	to coarse grained, translucent to transparent, subangular to subrounded, moderate to low sphericity, poorly sorted, white argillaceous matrix in part, quartz overgrowths, common siliceous cement, no
2700m	10	to coarse grained, translucent to transparent, subangular to subrounded, moderate to low sphericity, poorly sorted, white argillaceous matrix in part, quartz overgrowths, common siliceous cement, no significant dolomitic cement, no shows, very
2700m		to coarse grained, translucent to transparent, subangular to subrounded, moderate to low sphericity, poorly sorted, white argillaceous matrix in part, quartz overgrowths, common siliceous cement, no significant dolomitic cement, no shows, very poor to no visual porosity.
2700m		<pre>to coarse grained, translucent to transparent, subangular to subrounded, moderate to low sphericity, poorly sorted, white argillaceous matrix in part, quartz overgrowths, common siliceous cement, no significant dolomitic cement, no shows, very poor to no visual porosity. <u>SANDSTONE</u>: (Type 2): As above, dolomitic</pre>
2700m		<pre>to coarse grained, translucent to transparent, subangular to subrounded, moderate to low sphericity, poorly sorted, white argillaceous matrix in part, quartz overgrowths, common siliceous cement, no significant dolomitic cement, no shows, very poor to no visual porosity. <u>SANDSTONE</u>: (Type 2): As above, dolomitic cement, 5% dull yellow to gold mineral</pre>
2700m	65	<pre>to coarse grained, translucent to transparent, subangular to subrounded, moderate to low sphericity, poorly sorted, white argillaceous matrix in part, quartz overgrowths, common siliceous cement, no significant dolomitic cement, no shows, very poor to no visual porosity. <u>SANDSTONE</u>: (Type 2): As above, dolomitic cement, 5% dull yellow to gold mineral fluorescence, trace pyrite.</pre>
2700m	65	<pre>to coarse grained, translucent to transparent, subangular to subrounded, moderate to low sphericity, poorly sorted, white argillaceous matrix in part, quartz overgrowths, common siliceous cement, no significant dolomitic cement, no shows, very poor to no visual porosity. <u>SANDSTONE</u>: (Type 2): As above, dolomitic cement, 5% dull yellow to gold mineral fluorescence, trace pyrite. <u>SILTSTONE</u>: As above.</pre>

Lithology Descriptions

Depth	<u>%</u>	Description
2705m	Trace .	<u>SANDSTONE</u> : As above.
	45	<u>SANDSTONE</u> : (Type 2): As above, very
		argillaceous in part, very light trace
		mineral fluorescence.
	20	<u>SILTSTONE</u> : As above.
	5	<u>CLAYSTONE</u> : As above.
	30	<u>COAL</u> : Black to dark brown, silty in part,
		earthy, waxy to subvitreous, subconchoidal,

2710m	Trace	SANDSTONE: As above, heavy siliceous cement.
		very rare dolomite cement.
	45	<u>SANDSTONE</u> : (Type 2): As above, very light
		trace dull yellow to gold mineral
		fluorescence, trace pyrite.
	30	<u>SILTSTONE</u> : As above.
	20	<u>COAL</u> : Very silty in part.
	5	<u>CLAYSTONE</u> : As above.

2715m

40

SANDSTONE: (Type 2): Light grey to light brown, fawn aggregates, quartz, very fine to fine grains, subangular to subrounded, moderately sorted, moderate sphericity, common carbonaceous fragments and mica, rare feldspar, commonly very argillaceous, argillaceous matrix (white), very light trace dull yellow to gold mineral fluorescence, no shows, very poor to poor visual porosity.

fractured in part, blocky, hard, brittle.

Lithology Descriptions

Depth	<u>%</u>	Description
2715m cont.	55	<u>SILTSTONE</u> : As above.
	5	<u>CLAYSTONE</u> : As above.
	Trace	<u>SANDSTONE</u> : Cemented quartz grains (silica).
		medium grained.
	Trace	<u>COAL</u> : As above.
2720m	5	<u>SANDSTONE</u> : (Type 2): As above.
	5	<u>SILTSTONE</u> : As above.
	Trace	<u>CLAYSTONE</u> : As above.
	90	<u>COAL</u> : Black to dark brown, predominantly
		black, waxy, earthy to predominantly
		subvitreous, subconchoidal fractures in part,
		blocky, hard, brittle, silty in part, very
		light trace blue white fluorescent amber.
2725m	30	<u>SANDSTONE</u> : (Type 2): As above, medium to
		coarse quartz grains, translucent to
		transparent, weak silica cement and dolomitic
		cement, very light trace dull yellow white
		fluorescence.
	70	SILTSTONE: Medium brown to dark brown,
		argillaceous, carbonaceous, silt sized quartz
		grains, white mica and carbonaceous
		fragments/laminae in an argillaceous matrix,
		blocky to subfissile, soft to firm,
		predominantly firm.
		Note: Coal and siltstone still have crush cut
		no fluorescence (pale milky yellow), some

colour residual ring.

Lithology Descriptions

Depth	<u>%</u>	Description
2725m cont.	Trace	<u>CLAYSTONE</u> : As above, (cavings).
	Trace	<u>COAL</u> : As above.
2730m	60	<u>SANDSTONE</u> : (Type 2): As above, fine to very
		coarse quartz grains, no shows.
	30	<u>SILTSTONE</u> : As above.
	10	<u>CLAYSTONE</u> : As above.
	Trace	<u>COAL</u> : As above.
2735m	30	<u>SANDSTONE</u> : (Type 2): As above, trace quartz
		grains.
	60	<u>SILTSTONE</u> : As above, arenaceous to
		argillaceous.
	Trace	<u>CLAYSTONE</u> : As above.
	10	<u>COAL</u> : As above.
2740m	80	<u>SANDSTONE</u> : (Type 2): Light grey to medium
		brown, aggregates very fine to fine grains,
		quartz, mica, carbonaceous matrix and rare
		feldspar, quartz subangular to subrounded,
		moderate to low sphericity, moderately
		sorted, white to brown argillaceous matrix,
		grades to arenaceous siltstone in part, very
		poor to poor visual porosity, trace dolomitic
		cement, no shows.
	15	<u>SILTSTONE</u> : As above, trace pyrite.
	5	<u>CLAYSTONE</u> : As above.
	Trace	<u>COAL</u> : As above

Lithology Descriptions

<u>Depth</u>	<u>%</u>	Description
2745m	60	<u>SANDSTONE</u> : As above, very argillaceous, no
		shows.
	30	SILTSTONE: As above, very argillaceous.
	Trace	<u>CLAYSTONE</u> : As above.
	10	<u>COAL:</u> Predominantly black, subvitreous,
		common subconchoidal fracture, blocky, hard,
		brittle, rare amber.

2750m	40	<u>SANDSTONE</u> : As above.
	40	<u>SILTSTONE</u> : As above.
	20	<u>COAL</u> : As above.
	Trace	<u>CLAYSTONE</u> : As above.

60

35

2755m

SANDSTONE: (Type 2): Light grey, beige/fawn to light medium brown, aggregates, very fine to fine grained quartz, mica, carbonaceous fragments and laminae, rare feldspar, quartz grains subangular to subrounded, moderate sphericity, very argillaceous in part, moderately sorted, white to light brown, argillaceous matrix, friable, very poor to poor visual porosity, trace dolomite cement, dull yellow to gold mineral fluorescence, no shows.

35	<u>SILTSTONE</u> : As above.
5	<u>CLAYSTONE</u> : As above.
Trace	<u>COAL</u> : As above.

Lithology Descriptions

Depth	<u>%</u>	Description
2760m	30	<u>SANDSTONE</u> : (Type 2): As above.
	50	<u>SILTSTONE</u> : As above.
	Trace	<u>CLAYSTONE</u> : As above.
	20	<u>COAL:</u> As above, predominantly black, silty in
		part, predominantly subvitreous,
		subconchoidal fractures in part, nodular and
		vein-like pyrite in part, hard, brittle,
		blocky.
2765m	20	<u>SANDSTONE</u> : (Type 2): As above, very
		argillaceous in part, no shows.
	80	SILTSTONE: As above, argillaceous in part.
	Trace	<u>CLAYSTONE</u> : As above.
	Trace	<u>COAL</u> : As above.
2770m	30	SANDSTONE: (Type 2): Becoming increasingly
2770m	30	<u>SANDSTONE</u> : (Type 2): Becoming increasingly argillaceous and grading to arenaceous,
2770m	30	
2770m	30 60	argillaceous and grading to arenaceous,
2770m		argillaceous and grading to arenaceous, siltstone/mudstone.
2770m		argillaceous and grading to arenaceous, siltstone/mudstone. <u>SILTSTONE</u> : Medium to dark brown, very
2770m		argillaceous and grading to arenaceous, siltstone/mudstone. <u>SILTSTONE</u> : Medium to dark brown, very argillaceous and carbonaceous, scattered silt
2770m		argillaceous and grading to arenaceous, siltstone/mudstone. <u>SILTSTONE</u> : Medium to dark brown, very argillaceous and carbonaceous, scattered silt sized quartz grains, white mica, rare
2770m		argillaceous and grading to arenaceous, siltstone/mudstone. <u>SILTSTONE</u> : Medium to dark brown, very argillaceous and carbonaceous, scattered silt sized quartz grains, white mica, rare feldspar, common carbonaceous flecks and
2770m		argillaceous and grading to arenaceous, siltstone/mudstone. <u>SILTSTONE</u> : Medium to dark brown, very argillaceous and carbonaceous, scattered silt sized quartz grains, white mica, rare feldspar, common carbonaceous flecks and laminae, light to dark brown argillaceous
2770m	60	argillaceous and grading to arenaceous, siltstone/mudstone. <u>SILTSTONE</u> : Medium to dark brown, very argillaceous and carbonaceous, scattered silt sized quartz grains, white mica, rare feldspar, common carbonaceous flecks and laminae, light to dark brown argillaceous matrix.
2770m	60 10	argillaceous and grading to arenaceous, siltstone/mudstone. <u>SILTSTONE</u> : Medium to dark brown, very argillaceous and carbonaceous, scattered silt sized quartz grains, white mica, rare feldspar, common carbonaceous flecks and laminae, light to dark brown argillaceous matrix. <u>COAL</u> : As above.
2770m	60 10	argillaceous and grading to arenaceous, siltstone/mudstone. <u>SILTSTONE</u> : Medium to dark brown, very argillaceous and carbonaceous, scattered silt sized quartz grains, white mica, rare feldspar, common carbonaceous flecks and laminae, light to dark brown argillaceous matrix. <u>COAL</u> : As above.

Lithology Descriptions

Depth	<u>%</u>	Description
2775m cont.	Trace	<u>COAL</u> : As above.
	Trace	<u>CLAYSTONE</u> : As above.
2780m	10	SANDSTONE: Loose unconsolidated quartz grains
		and aggregates, predominantly very coarse to
		coarse grains, translucent to transparent,
		colourless to faint milky white, grains often
		shattered, subangular to subrounded, moderate
		sphericity, moderately sorted, silica cement,
		very rare white argillaceous matrix, pyrite
		inclusions in quartz in part, aggregates,
		very hard, no visual porosity.
	30	<u>SANDSTONE</u> : (Type 2): As above.
	60	<u>SILTSTONE</u> : As above.
	Trace	<u>COAL</u> : As above.
	Trace	<u>CLAYSTONE</u> : As above.
2785m	10	SANDSTONE: As above, few more unshattered
		grains and fewer aggregates suggest less
		cementation therefore possibly better
		porosity and permeability than above.
	40	<u>SANDSTONE</u> : (Type 2): As above, argillaceous.
	50	<u>SILTSTONE</u> : As above.
	Trace	<u>COAL</u> : As above.
	Trace	<u>CLAYSTONE</u> : As above.
2790m	30	SANDSTONE: (Type 2): As above, 10% dolomitic

.

<u>SANDSTONE</u>: (Type 2): As above, 10% dolomitic cement, dull yellow to gold mineral

Lithology Descriptions

Depth	<u>%</u>	Description
2790 cont.		fluorescence, dolomitic cement sandstone hard
		and medium grey colour, no shows.
	5	SANDSTONE: Unconsolidated translucent to
		transparent quartz grains, very fine to fine
		grained, subangular to subrounded, moderate
		to well sorted, white argillaceous matrix, no
		cut, fair inferred visual porosity, no shows.
	65	<u>SILTSTONE</u> : As above.
	Trace	<u>CLAYSTONE</u> : As above.
	Trace	<u>COAL</u> : As above.
2795m	45	<u>SANDSTONE</u> : (Type 2): As above, trace
		dolomitic cement, no shows.
	55	<u>SILTSTONE</u> : As above.
	Trace	<u>COAL</u> : As above.
	Trace	<u>CLAYSTONE</u> : As above.
2800m	30	<u>SANDSTONE</u> : (Type 2): As above.
	60	<u>SILTSTONE</u> : As above.
	10	SANDSTONE: Loose, unconsolidated, small
		aggregate, very fine to fine grains,
		subangular to subrounded, moderate to well
		sorted, moderate sphericity, white
		argillaceous matrix present between grains in
		aggregates, fair visual porosity.
	Trace	<u>COAL</u> : As above.
	Trace	<u>CLAYSTONE</u> : As above.

<u>SAWBELLY-1</u>

Lithology Descriptions

<u>Depth</u>	<u>%</u>	Description
2805m	40	<u>SANDSTONE</u> : (Type 2): As above, no shows.
	55	<u>SILTSTONE</u> : Light brown to dark brown,
		argillaceous to arenaceous, as above.
	5	SANDSTONE: Medium to coarse grained, loose
		grains and well cemented aggregates, larger
		grains and aggregates often shattered,
		translucent to transparent, subangular to
		subrounded, moderate sphericity, moderately
		sorted, silica cement, no visual porosity, no
		shows.
	Trace	<u>COAL</u> : As above, trace pyrite.
	Trace	<u>CLAYSTONE</u> : As above.
2810m	70	<u>SANDSTONE</u> : (Type 2): Light grey to medium
		brown, aggregates, subangular to subrounded,
		moderate sphericity quartz grains, rare
		feldspar, white mica and carbonaceous flecks
		and laminae, variable white argillaceous
		matrix, moderately sorted, grades to
		arenaceous siltstone/mudstone, friable to
		soft.
	30	<u>SILTSTONE</u> : As above.
	Trace	<u>SANDSTONE</u> : As above.
	Trace	<u>COAL</u> : As above, trace pyrite.
	Trace	<u>CLAYSTONE</u> : As above.
2815m	40	<u>SANDSTONE: (Type 2): As above, trace pyrite,</u>

very coarse to coarse quartz grains, no shows.

Lithology Descriptions

Depth	<u>%</u>	Description
2815m cont.	60	<u>SILTSTONE</u> : As above.
	Trace	<u>CLAYSTONE</u> : As above.
	Trace	<u>COAL</u> : As above.
2820m	40	<u>SANDSTONE</u> : (Type 2): As above, silica
		cement, no shows.
	60	SILTSTONE: Light to dark brown, predominantly
		medium, argillaceous and carbonaceous, some
		cuttings show few visual constants while
		others quartz, feldspar, white mica and
		carbonaceous fragments in argillaceous
		matrix.
	Trace	<u>CLAYSTONE</u> : As above.
	Trace	<u>COAL</u> : As above.
2825m	10	SANDSTONE: Fine grained, loose,
		unconsolidated quartz grains, subangular to
		subrounded, moderate to high sphericity,
		moderate to well sorted, white argillaceous
		matrix, rare mica, fair porosity, no shows.
	10	<u>SANDSTONE</u> : (Type 2): As above.
	40	<u>SILTSTONE</u> : As above.
	10	<u>CLAYSTONE</u> : As above, (cavings).
	30	<u>COAL</u> : Predominantly black.
2830m	15	<u>SANDSTONE</u> : Loose unconsolidated quartz

grains, small aggregates, medium to very

coarse, poorly sorted, loose grains,

.

Lithology Descriptions

Depth	<u>%</u>	Description
2830m cont.		subangular to subrounded, moderate
		sphericity, silica cement, trace white
		argillaceous matrix, no visual porosity,
		loose grains fair to good, no shows.
	10	SANDSTONE: (Type 2): As above, no shows.
	65	SILTSTONE: As above, very carbonaceous in
		places.
	5	<u>CLAYSTONE</u> : As above,
	Trace	<u>ROCK FLOUR</u> : White to beige, soft,
		argillaceous, common quartz grains, grading to
		arenaceous siltstone/mudstone.
	5	<u>COAL</u> : As above.
2835m	75	<u>SANDSTONE</u> : As above, medium to very coarse,
		very poorly sorted, porosity is fair to good
		where uncemented, none where cemented.
	10	<u>SANDSTONE</u> : (Type 2): As above.
	10	<u>SILTSTONE</u> :
	5	<u>COAL</u> : As above.
	Trace	<u>CLAYSTONE</u> : As above.
2840m	20	<u>SANDSTONE</u> : As above.
	50	<u>SANDSTONE</u> : (Type 2): As above.
	30	<u>SILTSTONE</u> : As above.
	Trace	<u>CLAYSTONE</u> : As above.
	Trace	<u>COAL</u> : As above.
2845m	30	<u>SILTSTONE</u> : Medium to dark brown, very

carbonaceous, grades to coal, firm.

Lithology Descriptions

I

<u>Depth</u>	<u>%</u>	Description
2845m cont.	70	<u>COAL</u> : Dark brown to black, silty in part,
		earthy to predominantly subvitreous,
		subconchoidal fracture in part, blocky, hard,
		brittle.
	Trace	SANDSTONE: (Type 2): As above, medium to
		very coarse quartz grains.
	Trace	<u>CLAYSTONE</u> : As above.
2850m	65	<u>SANDSTONE</u> : (Type 2): Light grey to light
		brown, aggregates of predominantly fine to
		coarse quartz grains, mica, trace feldspar,
		carbonaceous flecks and laminae, variable
		amount of argillaceous matrix (white) grades
		to arenaceous siltstone/mudstone in part,
		large amount calcareous/dolomitic cement,
		5-10% predominantly moderate bright yellow
		fluorescence, very calcareous, none to very
		poor visual porosity, no shows.
	30	<u>SILTSTONE</u> : As above.
	Trace	<u>CLAYSTONE</u> : As above.
	5	<u>COAL</u> : As above.
2855m	50	<u>SANDSTONE</u> : (Type 2): As above 5% mineral
		fluorescence as above, no shows.
	50	<u>SILTSTONE</u> : As above.
	Trace	<u>CLAYSTONE</u> : As above.
	Trace	<u>COAL</u> : As above.
2860m	100	<u>COAL</u> : Predominantly black, subvitreous,

common hackly to subconchoidal fracture,

Lithology Descriptions

<u>Depth</u>	<u>%</u>	Description
2860m cont.	_	hard, brittle, blocky, trace carbonaceous
		siltstone.
2865m	100	COAL: As above.
2009 m	100	
2870m	100	<u>COAL</u> : As above.
2875m	80	<u>COAL</u> : As above.
	10	<u>SILTSTONE</u> : As above.
	Trace	<u>CLAYSTONE</u> : As above.
	10	<u>SANDSTONE</u> : (type 2): As above.
2880m	70	SANDSTONE: Loose, unconsolidated and small
		aggregates, fine to very fine quartz grains,
		subangular to subrounded, moderate to high
		sphericity, moderately sorted, white
		argillaceous matrix, fair visual porosity, no
		shows.
	20	<u>SANDSTONE</u> : (Type 2): Aggregates of quartz
		grains, light grey to beige to light brown,
		predominantly fine grained, composed of
		quartz, mica, carbonaceous flecks and laminae
		and feldspar, white to light brown
		argillaceous matrix, friable to soft, very
		poor to poor visual porosity, no shows, very
		light trace mineral fluorescence.
	10	<u>SILTSTONE</u> : As above.
	Trace	<u>COAL</u> : As above.
	Trace	<u>CLAYSTONE</u> : As above.

Lithology Descriptions

Depth	<u>%</u>	Description
2885m	90	SANDSTONE: As above, fine to medium grain
		(rare coarse grains), light trace siliceous
		cement, fair to good visual porosity, no
		shows.
	5	<u>SANDSTONE</u> : (Type 2): As above, trace pyrite.
	5	<u>SILTSTONE</u> : As above.
	Trace	<u>CLAYSTONE</u> : As above.
	Trace	<u>COAL</u> : As above.
2890m	55	<u>SANDSTONE</u> : As above, fine to coarse, poorly
		sorted, fair to good porosity, no shows.
	30	<u>SANDSTONE</u> : (Type 2): Light grey to beige to
		light brown, aggregates composed quartz
		(subangular to subrounded, moderate to high
		sphericity, well sorted in part), white beige
		argillaceous matrix, small amount
		calcareous/dolomite cement, silica cement in
		part, very poor to poor visual porosity, no
		shows.
	10	<u>SILTSTONE</u> : As above.
	5	<u>COAL</u> : As above.
	Light Trace	<u>CLAYSTONE</u> : As above.
2895m	75	<u>SANDSTONE</u> : As above, fine to coarse,
		predominantly medium grain, well developed
		silica cement in part, fair to good visual
		porosity (where uncemented).
	10	<u>SANDSTONE</u> : (Type 2): As above, trace pyrite.
	10	<u>SILTSTONE</u> : As above.
	5	<u>COAL</u> : As above.
	Trace	<u>CLAYSTONE</u> : As above.

Lithology Descriptions

Depth	<u>%</u>	Description
2900m	35	SANDSTONE: As above, predominantly medium to
		coarse grains, loose quartz grains, larger
		grains shattered, silica cement and small
		amount argillaceous matrix present in
		aggregates, none to good visual porosity,
		aggregates friable to hard, no shows.
	35	SANDSTONE: (Type 2): As above, very fine to
		fine grain silica cement (quartz overgrowths)
		in part, very argillaceous in part, very poor
		to poor visual porosity, soft (argillaceous).
		friable (little matrix) to firm (silica
		cement), no shows, trace pyrite.
	30	<u>SILTSTONE</u> : As above.
	Trace	<u>COAL</u> : As above.
	Trace	<u>CLAYSTONE</u> : As above.
2905m	20	SANDSTONE: As above, no shows.
	50	SANDSTONE: (Type 2): As above, no shows.
	30	<u>SILTSTONE</u> : As above.
	Trace	<u>CLAYSTONE</u> : As above.
	Trace	<u>COAL</u> : As above.
2910m	10	<u>SANDSTONE</u> : As above.
	70	<u>SANDSTONE</u> : (Type 2): As above, trace pyrite.
	20	<u>CLAYSTONE</u> : As above.
	Trace	<u>COAL</u> : As above.
2915m	60	<u>SANDSTONE</u> : (Type 2): Very fine to fine

grained quartz aggregates, light grey to

Lithology Descriptions

Depth <u>%</u> Description

2915m cont.

2920m

40

Trace

45

15

40

light medium brown, subangular to subrounded, moderate sphericity, moderately sorted, feldspar, carbonaceous fragments and laminae, white mica, variable cement, white to beige argillaceous matrix, grades to arenaceous siltstone in part, silica cement in part, friable to moderately hard if well cemented, trace pyrite, none to very poor visual porosity, 5% dull yellow to gold fluorescence (mineral-dolomite/calcite) mainly dolomite. SILTSTONE: Light to dark brown, scattered quartz grains, medium to very coarse quartz grains, subangular to subrounded, rare feldspar, common carbonaceous fragments and laminae, white mica, argillaceous and carbonaceous, some cuttings very argillaceous, soft to firm, blocky to subfissile.

<u>COAL</u>: As above.

<u>SANDSTONE</u>: (Type 2): As above. <u>SILTSTONE</u>: As above. <u>COAL</u>: Black to dark brown, predominantly subvitreous, subconchoidal fracture in part, silty in part, hard, brittle, blocky.

2925m	20	<u>COAL</u> : As above.
	70	<u>CLAYSTONE</u> : Light to medium grey, very
		calcareous, even colour and texture, common

Lithology Descriptions

<u>Depth</u>	<u>%</u>	Description
2925m cont.		forams, calcareous fragments, very
		argillaceous, (cavings).
	5	SANDSTONE: (Type 2): As above, medium to
		coarse quartz grains, no shows.
	5	<u>SILTSTONE</u> : As above.
2930m	70	<u>CLAYSTONE</u> : As above, (cavings).
	20	<u>SILTSTONE</u> : As above.
	10	SANDSTONE: (Type 2): As above, no shows.
	Trace	<u>COAL</u> : As above.
2935m	60	<u>CLAYSTONE</u> : As above.
	30	<u>SILTSTONE</u> : As above.
	10	<u>SANDSTONE</u> : (Type 2): As above, light trace
		moderately bright to dull yellow gold
		fluorescence (calcite to dolomite), rare
		medium to coarse quartz grains, no shows.
	Trace	<u>COAL</u> : As above.
2940m	50	<u>CLAYSTONE</u> : As above.
	25	<u>SILTSTONE</u> : As above.
	15	<u>SANDSTONE</u> : (Type 2): No shows.
	10	<u>SANDSTONE</u> : Loose, unconsolidated,
		predominantly medium to very coarse grain,
		well rounded to subangular, larger grains
		shattered, very little matrix but well
		cemented by silica in part, visual porosity
		good where uncemented, no shows.
	Trace	<u>COAL</u> : As above.

Lithology Descriptions

Depth	<u>%</u>	Description
2945m	60	SANDSTONE: Loose, unconsolidated, medium to
		coarse grained (predominantly medium), grades
		into low matrix type 2 sandstone which is
		predominantly fine grained with 5% white
		argillaceous matrix, subangular to
		subrounded, silica cement in part, moderate
		to poorly sorted, poor to good visual
		porosity.
	10	<u>SANDSTONE</u> : (Type 2): As above, common
		carbonaceous fragments, mica, white, beige
		argillaceous matrix, rare lithic grains (very
		fine grains, dark grey chert), very light
		trace bright to dull yellow, yellow to gold
		mineral fluorescence (dolomite to calcite).
	20	<u>SILTSTONE</u> : As above.
	10	<u>CLAYSTONE</u> : As above.
	Trace	<u>COAL</u> : As above.
2950m	60	<u>SANDSTONE</u> : Predominantly medium to coarse, as
		above.
-	Trace	<u>SANDSTONE</u> : (Type 2): As above.
	Trace	<u>SILTSTONE</u> : As above.
	Trace	<u>CLAYSTONE</u> : As above.
	40	<u>COAL</u> : Black, predominantly subvitreous,
		hackly to striated and subconchoidal
		fractures in part, hard, brittle, blocky.

2955m

85

<u>SANDSTONE</u>: As above, no shows, fair to very good visual porosity.

.

Lithology Descriptions

<u>Depth</u>	<u>%</u>	Description
2955m cont.	5	<u>SANDSTONE</u> : (Type 2): As above, trace mica,
		trace pyrite, no shows.
	Trace	<u>SILTSTONE</u> : As above.
	Trace	<u>CLAYSTONE</u> : As above, trace glauconite.
	10	<u>COAL</u> : As above.
2960m	85	<u>SANDSTONE</u> : Loose, unconsolidated,
		predominantly medium to coarse, quartz
		grains, subangular to subrounded, moderate
		<pre>sphericity, moderately sorted, trace matrix</pre>
		and silica cement, fair to very good visual
		porosity, no shows.
	5	SANDSTONE: (Type 2): As above, no shows.
	10	<u>SILTSTONE</u> : As above.
	Trace	<u>CLAYSTONE</u> : As above.
	Trace	<u>COAL</u> : As above.
2965m	90	<u>SANDSTONE</u> : Loose, unconsolidated to small
		aggregates, fine to very coarse,
		predominantly medium to coarse, subangular to
		subrounded, moderate sphericity, poorly
		sorted, trace glauconite, white argillaceous
		matrix in part, dolomite and silica cements,
		rare feldspar, mica and lithic fragments in
		finer grained aggregates, trace dull yellow
		gold mineral fluorescence (dolomite), no
		shows.
	5	<u>SANDSTONE</u> : (Type 2): As above.
	5	<u>SILTSTONE</u> : As above.

Lithology Descriptions

Depth	<u>%</u>	Description
2965m cont.	Trace	<u>CLAYSTONE</u> : As above.
	Trace	<u>COAL</u> : As above.
2970	60	SANDSTONE: As above, aggregates cemented by
		dolomite and silica cement.
	5	SILTSTONE: Light to dark brown, argillaceous.
		carbonaceous composed of silt sized scattered
		quartz grains, rare feldspar, mica,
		carbonaceous flecks and laminae,
		predominantly firm, blocky, subfissile,
		grades into very fine to fine grained
		sandstone and coal.
	5	<u>SANDSTONE</u> : (Type 2): As above, very fine to
		fine grained, 10-30% argillaceous matrix,
		common carbonaceous flecks and laminae
		grading to siltstone, trace pyrite.
	30	<u>COAL</u> : Predominantly black, occasional dark
		brown, subconchoidal fractures in part, hard,
		brittle, blocky.
	Trace	<u>CLAYSTONE</u> : As above.
2975m	20	<u>SANDSTONE</u> : As above, no shows.
	20	<u>SANDSTONE</u> : (Type 2): As above, no shows.
	50	<u>SILTSTONE</u> : As above.
	10	<u>COAL</u> : As above.
	Trace	<u>CLAYSTONE</u> : As above.
2980m	75	<u>SILTSTONE</u> : Light brown to dark brown,

75 <u>SILTSTONE</u>: Light brown to dark brown, predominantly medium brown, composed of

Lithology Descriptions

<u>Depth</u>	<u>%</u>	Description
2980m cont.		scattered silt sized quartz grains, white
		mica, common carbonaceous flecks and laminae,
		rare feldspar interbedded with light grey,
		very fine to fine grained sandstone in part,
		soft to predominantly firm, (no shows).
	20	<u>SANDSTONE</u> : (Type 2): Aggregates of very fine
		to fine grained quartz, subangular to
		subrounded, moderate to high sphericity,
		moderate to well sorted, common white mica
		and carbonaceous fragments, rare feldspar and
		lithics, variable white argillaceous matrix,
		some dolomite/silica cement, no shows.
	Trace	<u>SANDSTONE</u> : As above, trace pyrite.
	Trace	<u>CLAYSTONE</u> : As above.
	5	<u>COAL</u> : As above.
2985m	90	SILTSTONE: As above but becoming more
		argillaceous, grades into claystone in part.
	10	<u>SANDSTONE</u> : (Type 2): As above, medium to
		coarse quartz grains, subangular to
		subrounded, trace pyrite.
	Trace	<u>COAL</u> : As above.
	Trace	<u>CLAYSTONE</u> : As above.
2990m	90	<u>SILTSTONE</u> : As above.
	10	SANDSTONE: (Type 2): As above, 5% dull to
		rarely bright yellow mineral fluorescence
		(dolomite and calcite cement), trace medium

<u>SAWBELLY-1</u>

Lithology Descriptions

Depth	<u>%</u>	Description
2990 cont.	Trace	<u>CLAYSTONE</u> : As above.
	Trace	<u>COAL</u> : As above.
2995m	95	SILTSTONE: Light to dark brown, composed of
		scattered silt sized quartz grains, white
		mica, rare feldspar, common carbonaceous
		fragments and laminae, argillaceous matrix,
		carbonaceous, arenaceous to very argillaceous
		in part, predominantly firm, predominantly
		blocky but subfissile in part, pale milky
		yellow crush cut and residual ring.
	5	SANDSTONE: (Type 2): As above, all sandstone
		has calcite/dolomite cement to moderately
		bright to dull yellow to yellow white mineral
		fluorescence, trace quartz grains, trace
		pyrite.
	Trace	<u>CLAYSTONE</u> : As above.
	Trace	<u>COAL</u> : As above.
3000m	60	<u>SILTSTONE</u> : As above.
	40	COAL: Predominantly black, subconchoidal
		fractures, hard, brittle, blocky.
	Trace	<u>SANDSTONE</u> : (Type 2):As above.
3005m	20	SILTSTONE: As above, grades into coal.
	80	<u>COAL</u> : As above, silty in part.

Lithology Descriptions

<u>Depth</u>	<u>%</u>	Description
3025m	95	<u>SILTSTONE</u> : Medium to dark brown,
		predominantly dark, argillaceous and
		carbonaceous, abundant plant fragments, firm,
		grades to carbonaceous mudstone, blocky to
		subfissile, fissile in part.
	Trace	<u>COAL</u> : As above.
	5	SANDSTONE: Loose quartz grains and
	5	aggregates, fine to medium grain, angular to
		subangular, predominantly subangular,
		moderate to poorly sorted, moderate
		sphericity composed of quartz, mica, rare
		feldspar, rare lithics, carbonaceous
		fragments in part, white argillaceous matrix,
		coarser grained aggregates well cemented by
		dolomite and silica, friable to hard, trace
		dull yellow/gold fluorescence, no cut.
	Trace	<u>CLAYSTONE</u> : As above.
3030m	70	<u>SANDSTONE</u> : Loose unconsolidated with small
		aggregates, fine to predominantly medium
		grain, angular to su bangular, because grains
		been cemented, clasts have nearly all been
		shattered, very straight faces on some quartz
		grains due to overgrowths, aggregates friable
		to hard, none to poor visual porosity,
		dolomite and silica and siderite? cements,
		trace pyrite.
	30	<u>SILTSTONE</u> : As above.
	Trace	<u>CLAYSTONE</u> : As above.
	Trace	<u>COAL</u> : As above.

Lithology Descriptions

<u>Depth</u>	<u>%</u>	Description
3035m	85	SANDSTONE: Fine to very coarse, poorly
		sorted.
	5	SANDSTONE: (Type 2): As above, 2% dull to
		moderately bright yellow mineral fluorescence
		(dolomite/siderite?).
	5	<u>SILTSTONE</u> : As above.
	5	<u>COAL</u> : As above.
	Trace	<u>CLAYSTONE</u> : As above.

3040m

95

5

SANDSTONE: Loose, unconsolidated quartz grains and small aggregates, fine to very coarse grains, predominantly medium to coarse grained, very poorly sorted, larger grains and silica cement aggregates shattered, subangular to subrounded, less shattered grains than above becoming less cementation, small amount argillaceous matrix in part, heavy trace silica, dolomite/siderite? cement, poor to good visual porosity, no shows, trace dull to moderately bright yellow to yellow white mineral fluorescence. SANDSTONE: (Type 2): Aggregates subangular to subrounded, moderate to high sphericity, moderate to well sorted, white mica, feldspar, rare lithics, carbonaceous fragments, white argillaceous matrix, friable to hard where silica, dolomite/siderite cement, very poor to poor visual porosity, trace dull to moderately bright yellow,

Lithology Descriptions

Depth	<u>%</u>	Description
3040m cont.		yellow to white mineral fluorescence, trace
		pyrite, no shows.
	Trace	<u>SILTSTONE</u> : As above.
	Trace	<u>CLAYSTONE</u> : As above.
	Trace	<u>COAL</u> : As above.
3045m	90	<u>SANDSTONE</u> : As above.
	5	<u>SILTSTONE</u> : As above.
	5	<u>SANDSTONE</u> : (Type 2): As above.
	Trace	<u>COAL</u> : As above.
	Trace	<u>CLAYSTONE</u> : As above.
3050m	95	SANDSTONE: Loose, unconsolidated, small
		aggregates, medium to coarse grains, angular
		to subangular, moderate to low sphericity,
		poorly sorted, most grains shattered due to
		heavy cement, common silica and
		dolomite/siderite? cement, none to very poor
		visual porosity, no shows.
	Trace	<u>SANDSTONE</u> : (Type 2): As above, no shows,
		trace yellow to gold dull mineral
		fluorescence, moderate to bright siderite?
	5	<u>SILTSTONE</u> : As above.
	Trace	<u>CLAYSTONE</u> : As above.
	Trace	<u>COAL</u> : As above.

3055m

95

<u>SANDSTONE</u>: Medium to coarse, no shows. <u>SANDSTONE</u>: (Type 2): As above, Light trace Trace dull to moderately bright yellow to yellow white fluorescence dolomite/siderite.

Lithology Descriptions

Depth	<u>%</u>	Description
3055m cont.	5	<u>SILTSTONE</u> : As above.
	Trace	<u>CLAYSTONE</u> : As above.
	Trace	<u>COAL</u> : As above.
3060m	90	SANDSTONE: Fine to very coarse, predominantly
		medium to coarse, very poorly sorted, loose.
		unconsolidated aggregates, angular to
		subangular, moderate to low sphericity,
		common silica, dolomite/siderite and rare
		pyrite cements, none to very poor visual
		porosity, no shows.
	5	<u>SANDSTONE</u> : (Type 2): Fine grained
		aggregates, composed of quartz (subangular to
		<pre>subrounded, moderate sphericity, moderately</pre>
		sorted), rare feldspar and lithics, mica and
		carbonaceous fragments/laminae, crystal faces
		on recrystalized quartz, common white to
		beige argillaceous matrix, dolomite/siderite
		cement, rarer silica cement, none to very
		poor visual porosity, trace mica, trace
		pyrite, no shows.
	5	<u>SILTSTONE</u> : As above.
	Trace	<u>CLAYSTONE</u> : As above.
	Trace	<u>COAL</u> : As above.
3065m	85	<u>SANDSTONE</u> : As above.

5

<u>SANDSTONE</u>: (Type 2): Dull to moderately bright yellow white to yellow mineral fluorescence dolomite/siderite.

Lithology Descriptions

10	SILTSTONE: As above, medium to dark brown,
	argillaceous, carbonaceous, composed of
	scattered quartz, rare feldspar, mica,
	carbonaceous flecks and laminae, common plant
	fragments, predominantly firm, subfissile to
	blocky.
Trace	<u>CLAYSTONE</u> : As above, (cavings).
Trace	<u>COAL</u> : As above.
10	SANDSTONE: (Type 2): Light grey to light
	brown, very fine to fine grained aggregates,
	composed of quartz, feldspar, mica,
	carbonaceous fragments and laminae, very
	argillaceous in places, grading to siltstone,
	no shows.
80	SANDSTONE: As above, excellent crystal faces
	on recrystalized quartz.
10	<u>SILTSTONE</u> : As above.
Trace	<u>COAL</u> : As above.
Trace	<u>CLAYSTONE</u> : As above.
	Trace Trace 10 30 10 Trace

(04900226)

Lithology Descriptions

Depth	<u>%</u>	Description
3005m cont.	Trace	<u>SANDSTONE</u> : (Type 2): As above, calcareous
		cement in part (trace), trace medium quartz
		grains.
	Trace	<u>CLAYSTONE</u> : As above (cavings).
3010m	90	SILTSTONE: Predominantly dark brown, very
		carbonaceous and argillaceous, rare plant
		fragments, clay matrix, almost all
		carbonaceous claystone in part, in coarser
		cuttings do have silt sized quartz, mica,
		rare feldspar, complete gradation into coal,
		firm.
	10	<u>COAL</u> : Black, subvitreous, subconchoidal,
		"striated" surface upon fracture, blocky,
		hard, brittle.
	Trace	<u>SANDSTONE</u> : (Type 2): As above.
	Trace	<u>CLAYSTONE</u> : As above.
3015m	90	<u>SILTSTONE</u> : As above.
	10	<u>COAL</u> : As above.
	Trace	<u>SANDSTONE</u> : (Type 2): As above, trace pyrite.
	Trace	<u>CLAYSTONE</u> : As above.
3020m	100	<u>SILTSTONE</u> : As above.
	Trace	<u>COAL</u> : As above.
	Trace	SANDSTONE: (Type 2): As above, 2% dull to
		moderately bright yellow to white mineral
		fluorescence (dolomite/calcite).
	Trace	<u>CLAYSTONE</u> : As above.

APPENDIX 2

C

ľ

SIDEWALL CORE DESCRIPTIONS

<u>NO</u> .	Depth	<u>Rec</u> .	<u>B/R</u>	Description
	(m)	(mm)		
1	3022.5	25	В	SILTSTONE: argillaceous, carbonaceous, mica,
				very slightly calcareous, dark brown, soft to
				firm, silty, no fluorescence, moderately
				bright, moderate to slow streaming cut pale
				milky yellow, heavy cut residue (colourless in
				white light, bright pale to milky yellow in
				ultra-violet).
2	3008	35*	В	<u>SILTSTONE/MUDSTONE</u> : argillaceous, carbonaceous
				(common plant fragments), rare mica, medium to
				dark brown, firm, clayey to silty, no
				fluorescence, pale milky yellow crush cut,
				heavy cut residue (colourless in white light,
				bright pale to milky yellow in ultra-violet).
3	2997	LB	-	
4	2981	45	В	<u>MUDSTONE</u> : (coal), subvitreous to vitreous
				coal fragments and laminae, dark brown to
				black, firm to hard, no fluorescence, moderate
				to slow streaming cut pale milky yellow, heavy
				cut residue (colourless in white light, bright
				pale to milky yellow in ultra-violet).

COMMENTS: * Note: Rec. length estimated from amount of broken material in sample
 jar - not a direct measurement.
 LB = Lost Bullet
 E = Empty

-

SIDEWALL CORE DESCRIPTIONS

<u>NO</u> .	Depth	<u>Rec</u> .	<u>B/R</u>	Description
	(m)	(mm)		
5	2977	17	В	SILTSTONE: argillaceous, composed of silt sized
				quartz, rare feldspar, mica, carbonaceous
				fragments in argillaceous matrix, grades to
				very fine sandstone in part, light to medium
				brown, soft, very dull yellow to gold mineral
				fluorescence in sandstone (dolomite), very weak
				pale milky yellow crush cut, light cut residue
				(colourless in white light, very pale to milky
				yellow in ultra-violet).
6	2957	30	В	MUDSTONE: (coal), subvitreous to vitreous
				coal fragments and laminae interbedded with
				mudstone, dark brown to black, soft to firm, no
				fluorescence, slow streaming cut, pale to milky
				yellow, medium to light cut residue (colourless
				in white light, pale to milky yellow in
				ultra-violet).
7	2931	E	-	
8	2928	20	В	<u>SANDSTONE</u> : composed predominately of quartz
				(subangular to subrounded, moderate
				sphericity), rare feldspar, mica, carbonaceous
				fragments, abundant argillaceous matrix,
		,		(kaolinite) i.e. approximately 40%, grades to
				arenaceous mudstone, very fine to fine grained,
				light grey to white, friable to soft,

SIDEWALL CORE DESCRIPTIONS

<u>NO</u> .	<u>Depth</u>	<u>Rec</u> .	<u>B/R</u>	Description
	(m)	(mm)		
				none to very poor visual porosity, pinpoint
				bright yellow to white mineral fluorescence (no
				reaction to acid - siderite?), no cut.
9	2921	LB	-	
	·			
10	2913	30	В	<u>SANDSTONE</u> : composed predominately of quartz
				(subangular to subrounded, moderately
				sphericity), rare feldspar, trace mica,
				carbonaceous fragments, abundant argillaceous
				matrix, very fine grained, (kaolinitic?) i.e.
				approximately 20% grades to arenaceous
				siltstone, medium grey, heavily cemented in
				part, friable, nil to very poor visual
				porosity, trace pinpoint bright yellow to white
				mineral fluorescence (siderite?), no cut.
11	2906.5	LB	-	

TT.	2906.5	LB	-
12	2895	E	-
13	2877	LB	-

15

В

14 2860

<u>MUDSTONE</u>: scattered plant fragments but very even colour and texture, medium brown, no fissility, soft to firm, no fluorescence, very poor crush cut (from coaly fragments) pale to milky yellow (same colour residual ring).

SIDEWALL CORE DESCRIPTIONS

<u>NO</u> .	Depth	<u>Rec</u> .	<u>B/R</u>	Description
	(m)	(mm)		
15	2838	25	В	<u>SANDSTONE</u> : composed predominantly of quartz
				(subangular to subrounded, moderate
				sphericity), very fine grained, also rare
				feldspar, trace mica, carbonaceous fragments
				and laminae, abundant argillaceous matrix
				(kaolinitic), i.e. approximately 20% grades to
				arenaceous siltstone, medium grey, cemented in
				part, friable, nil to very poor visual
				porosity, trace pinpoint bright yellow to white
				fluorescence, no cut.
16	2822	30	В	SILTSTONE: argillaceous, arenaceous grading to
				very fine grained sandstone, medium brown,
				composed silt sized quartz, mica and
				carbonaceous material in argillaceous matrix,
				soft to friable, no fluorescence, no cut.
17	2817.5	25	В	<u>SILTSTONE</u> : argillaceous, carbonaceous,
				micaceous in part, medium brown, firm, grades
				into mudstone, no fluorescence, no direct cut
				but faint pale milky yellow residual ring.
18	2804	25	В	<u>SILTSTONE</u> : argillaceous, heavy trace
				carbonaceous fragments (silt sized), micaceous
				in part, rare feldspar, medium brown, soft to
				firm, grades into mudstone and very fine
				grained sandstone in part, no fluorescence, no
				direct cut but pale milky yellow residual ring.

· ·

SIDEWALL CORE DESCRIPTIONS

<u>NO</u> .	Depth	<u>Rec</u> .	<u>B/R</u>	Description
	(m)	(mm)		
19	2796.8	LB	-	
20	2772	LB	-	
21	2743	LB	-	
22	2713	LB	-	
23	2685	35	В	SANDSTONE: very fine grain, predominately
				quartz (subangular to subrounded, moderate
				sphericity), rare mica, common carbonaceous
				fragments, grades into arenaceous siltstone,
				argillaceous matrix, cemented in part, nil to
				very poor visual porosity, no fluorescence, no
				direct cut but pale milky yellow residual ring.
24	2661.7	LB	-	
25	2639.5	30	В	<u>MUDSTONE: massive, even colour and texture,</u>
				dark brown, trace mica, no visual organic
				matter, firm, no fluorescence, no direct cut
				but very faint milky yellow residual ring.
26	2607	40	В	SILTSTONE: argillaceous, mottled dark brown,
				light grey, dark brown, silty/argillaceous
				zones poorly laminated with light grey
				silty/arenaceous zones, friable, no visual
				porosity, no cut.

SIDEWALL CORE DESCRIPTIONS

<u>NO</u> .	Depth	<u>Rec</u> .	<u>B/R</u>	Description
	(m)	(mm)		
27	2570	LB	-	
28	2552	E	-	
29	2531	20	В	INTERBEDDED SANDSTONE & SILTSTONE: finely
				laminated, silty, dark brown, argillaceous,
				carbonaceous in part, sandstone light grey,
				very fine grained, common argillaceous matrix,
				dominantly quartz but also mica and
				carbonaceous fragments, some cementation,
				laminae sub-parallel to wavy/lenticular,
				boundaries sharp, laminae several mm thick,
				none to very poor visual porosity, no cut.
30	2500	-	В	<u>CUTTINGS</u> : calcareous claystone - probably
				Gippsland/Lakes Entrance cavings.
31	2460	LB	-	
32	2438	35	В	<u>MUDSTONE</u> : massive, even colour and texture,
				medium brown, trace mica, no visual
				carbonaceous debris, material, soft/plastic to
				firm, no fluorescence, no cut.
33	2431	25	В	SANDSTONE: very fine grained, predominantly
				quartz (subangular to subrounded, moderate
				sphericity), moderately well sorted, also

micaceous, carbonaceous fragments and rare

SIDEWALL CORE DESCRIPTIONS

<u>NO</u> .	Depth	<u>Rec</u> .	<u>B/R</u>	Description
	(m)	(mm)		
				feldspar, argillaceous matrix, friable, some
				cement (silica, dolomite), very poor to poor
				visual porosity, no fluorescence, no cut.
34	2423	30	В	MUDSTONE: massive, even colour and texture,
				very dark brown, rare very fine carbonaceous
				grains?, disseminated very fine grained pyrite
				and fine nodules of pyrite, thin (<0.5mm)
				stringer of siltstone, firm to hard, no
				fluorescence, no direct cut but trace
				moderately bright yellow to white residue.
35	2417	30	В	SANDSTONE: very fine to fine grained, composed
				predominantly of quartz, common mica,
				carbonaceous fragments, argillaceous matrix
				(kaolinite), subangular to subrounded,
				moderate sphericity, moderate to well sorted,
				very poor to poor visual porosity, no
				fluorescence, no direct cut.
36	2404	30	В	<u>SANDSTONE</u> : fine grained, composed predominantly
				of quartz (subangular to subrounded, moderate
				to high sphericity), moderate to well sorted,
				rare mica, abundant carbonaceous fragments,
				argillaceous matrix (kaolinitic?), very poor to
				poor visual porosity, trace pinpoint bright

yellow to white fluorescence, no cut.

.

1

SIDEWALL CORE DESCRIPTIONS

<u>NO</u> .	Depth	<u>Rec</u> .	<u>B/R</u>	Description
	(m)	(mm)		
37	2389.5	LB	-	
38	2381.5	30	В	<u>SANDSTONE</u> : very fine to fine grained, composed predominantly of quartz (subangular to subrounded, moderate to high sphericity), moderately sorted, rare mica, trace carbonaceous fragments, white argillaceous matrix, very poor visual porosity, no
				fluorescence, no cut.
39	2360	LB	-	
40	2331	25	-	SILTSTONE: argillaceous, silt sized quartz grains often brown in colour, trace mica and carbonaceous fragments, trace argillaceous matrix, firm, no fluorescence, very pale to milky yellow crush cut and light residue.
41	2309	25	В	SANDSTONE: very fine grained, composed predominantly of quartz (subangular to subrounded, moderate sphericity), moderate to well sorted, trace mica, trace carbonaceous fragments, trace feldspar and lithics, white to light grey argillaceous matrix, very poor visual porosity, no fluorescence, no cut.
42	2301	25	В	<u>SANDSTONE</u> : WITH SILTSTONE INTERBEDS: sandstone light grey, very fine to fine grained quartz,

predominantly (subangular to subrounded,

SIDEWALL CORE DESCRIPTIONS

<u>NO</u> .	Depth	<u>Rec</u> .	<u>B/R</u>	Description
	(m)	(mm)		
				moderate to high sphericity), moderately well
				sorted, rare mica and carbonaceous fragments,
				white argillaceous matrix, very poor to poor
				visual porosity, friable, siltstone medium
				brown, argillaceous with carbonaceous fragments
				and mica, contacts sharp and laminae
				subparallel but irregular and lenticular, no
				fluorescence, no cut.
43	2275	30	В	SILTSTONE: argillaceous, composed silt sized
				quartz grains, common mica and carbonaceous
				flecks and plant material, argillaceous matrix,
				medium to dark brown, firm, rare thin
				lenticular sandstone (very fine) interbeds, no
				fluorescence, very weak crush cut, pale to milky
				yellow ring residue.
44	2252	10	В	SILTSTONE: argillaceous, composed almost
				exclusively of silt sized quartz grains in
				white argillaceous matrix with conspicuous
				black carbonaceous specks, soft to firm, grades
				to mudstone, no fluorescence, no cut.
45	2240	40	В	COAL: black, vitreous to subvitreous, hackly to
				subconchoidal fracture, very flat fracture
				faces in part, disseminated pyrite laminae,

faces in part, disseminated pyrite laminae, nodular pyrite, hard, brittle, no fluorescence, instant streaming cut initially pale to milky

SIDEWALL CORE DESCRIPTIONS

<u>NO</u> .	Depth	<u>Rec</u> .	<u>B/R</u>	Description
	(m) ·	(mm)		
				yellow then intensifying to golden yellow,
				residue dark brown in white light, gold to
				yellow white in ultra-violet.
1.6	2223	20	D	
46	2223	30	В	<u>SILTSTONE</u> : argillaceous, composed silt sized
				quartz grains, mica (white), carbonaceous
				fragments and plant fragments, medium brown,
				firm, very weak crush cut and trace ring
				residue.
47	2156	30	В	MUDSTONE: dark brown, poorly laminated, even
				colour and texture, trace carbonaceous
				fragments, interbedded with light grey
				mudstone, firm, no fluorescence, slow streaming
				cut pale to moderately bright yellow to white,
				heavy residue ring, colourless residue in white
				light (cut from plant fragments/carbonaceous
				material).
48	2144.7	25	В	SILTSTONE: argillaceous, micromica, composed
				predominantly silt sized quartz grains, thin
	·			laminations of very fine grained sandstone
				(light grey colour), siltstone medium brown,
				firm, no fluorescence, weak crush cut pale to
				milky yellow, trace ring residue.
49	2116.8	25	В	<u>SANDSTONE</u> : very fine to coarse grained quartz,
				angular to subangular, moderate to low

•

SIDEWALL CORE DESCRIPTIONS

<u>NO</u> .	Depth	<u>Rec</u> .	<u>B/R</u>	Description
	(m)	(mm)		
				sphericity, very poorly sorted, light grey to
				medium brown, mottled colour, light grey to
				brown argillaceous matrix, silica cement,
				carbonaceous fragments, and white mica, very
				poor visual porosity, friable, no fluorescence.
				no cut.
50	2109	25	В	<u>SANDSTONE</u> : light grey, very fine to medium
				grained quartz (subangular to subrounded,
				moderate sphericity), poorly sorted, larger
				medium grains encased in "matrix" of very fine
				quartz grains which in turn is held together by
				white argillaceous matrix, rare mica,
				carbonaceous fragments and lithics, friable,
				very poor visual porosity, no fluorescence, no
				cut.
51	2066.8	30	В	<u>SANDSTONE</u> : light to medium brown, composed of
				very fine to coarse grained quartz (angular to
				subrounded moderate to low sphericity), very
				poorly sorted carbonaceous fragments and mica,
				brown argillaceous matrix, friable, very poor
				visual porosity, no fluorescence, no cut.
52	2041	40	В	<u>SANDSTONE</u> : light to medium brown, mottled
				colouring, very fine to coarse grained quartz
				(subangular to subrounded, moderate sphericity),

SIDEWALL CORE DESCRIPTIONS

<u>NO</u> .	<u>Depth</u>	<u>Rec</u> .	<u>B/R</u>	Description
	(m)	(mm)		
				iron oxide staining/cement, very poorly sorted,
				some brown argillaceous matrix (<5-10%),
				friable, very poor to fair visual porosity, no
				fluorescence, no cut.
53	2023	32	В	<u>SANDSTONE</u> : very fine to very coarse grains with
				siltstone/argillaceous matrix, quartz grains
				(subangular to wellrounded, moderate to low
				<pre>sphericity), very poorly sorted, white to dark</pre>
				brown, argillaceous matrix (>10%), carbonaceous
				fragments common, iron oxide staining or as
				cement, very poor visual porosity, no
				fluorescence, no cut.
54	2011	45	В	GREENSAND: very fine to very coarse grained
				quartz (predominantly fine), amorphous and
				pelletal glauconite 30% (fine to medium
				grains), trace pyrite, argillaceous matrix and
				iron oxide staining cement, very poorly sorted,
				very poor visual porosity, no fluorescence, no
				cut, noncalcareous.
55	2006	LB	-	
56	2000	50	В	<u>SANDSTONE</u> : very fine to medium grained, quartz

<u>SANDSTONE</u>: very fine to medium grained, quartz predominantly subangular to well rounded, moderate sphericity, poorly sorted, trace glauconite, white, brown to yellow argillaceous

:

SIDEWALL CORE DESCRIPTIONS

<u>NO</u> .	<u>Depth</u>	<u>Rec</u> .	<u>B/R</u>	Description
	(m)	(mm)		matrix, iron oxide and calcite as cement (very
				calcareous and reactive to 10% HCL), nil to
				very poor visual porosity, no fluorescence, no
				cut.
57	1994	55	В	<u>MUDSTONE</u> : dark brown to grey, abundant
				glauconite (approximately 30%), unidentified
				phyllosilicate (probably chlorite), soft to
				plastic, glauconite as amorphous masses and
				pelletal, very calcareous, no fluorescence, no
				cut.
58	1989	50	В	MUDSTONE: dark brown, abundant glauconite
				(approximately 20%, amorphous and pelletal),
				soft to plastic, very calcareous, trace pyrite,
				no fluorescence, no cut.
59	1983	50	В	MUDSTONE: medium grey, soft to plastic, uniform
				colour and texture, numerous pyritised burrows,
				pyritised fossil fragments, rare foraminafera,
		× .		highly calcareous, no fluorescence, no cut.
60	1976	45		MUDSTONE: light grey, firm, uniform colour and
				texture, no fossils, highly calcareous, no
				fluorescence, no cut.

(04900228)